THURSDAY, MARCH 18, 2021

NO.12 \$1.00

SUNSHINE WEEK: Promoting open government March 14-20. **P4**

Rebels are Polar League-Big Conference Champions

RECIPE@PINECOUNTYCOURIER.COM

YOUR RIGHT

TO KNOW

Moose Lake Willow River boys' basketball team (14-3) finished their regular season games on Friday, March 12, with an 84-66 victory over Chisholm on "Senior Night". On Tuesday, March 9, they defeated Wrenshall 71-45 and celebrated Parents' Night with roses and hand-written letters to their parents.

Ten Rebels scored in the Wrenshall game and two team members, Brady Watrin and Duane Broughton, were not in uniform that night because of injuries. At half-time the Rebels were in the lead, 58-15. In the second half, Phillip Sheetz added four more threes to his two in the first half and was the scoring leader finishing with 22 points. Mason Olson sunk five threes and finished with 21. Logan Orvedahl sunk two threes, Sam Dewey and Jimmy Walker each had one for a team effort of 15 threes. Scoring for the Rebels were Landin Kurhajetz 14, Alex Watrin 12, Orvedahl 10, Dewey 5, Walker 3, Zach Youngs, Drew Danielson, and Carter Johnson each with 2. The team was 4 for 5 from the line, with Alex Watrin making all four. Rebels won 71-45

in the game against Chisholm. With 10 minutes left in the first half, the Rebels were trailing 18-14. Carter Johnson and Duane Broughton were on the bench in street clothes because of injuries. Chisholm's starter. junior Jude Sundquist, ended the game with 35 of their 66 points. At the first half buzzer, the Rebels led 44 to 36. The Rebels made five out of six at the line. They had 15 threes once again. Olson had six, Sheetz four threes, Orvedahl, Dewey, Danielson, Brady Watrin and Chance Lunde each got one. Leading scorer for the night was Olson with 28, Watrin and Sheetz finished with 12 points. Orvedahl had 10, Lunde 8, Danielson and Sam Dewey had 5 each, and Kurhajetz with 4. Rebels won

The Rebels' JV team defeated Wrenshall, 68-45, and won over Chisholm 71-45.

The Rebels won the Polar League-Big conference, followed by Esko, South Ridge, Two Harbors, Barnum, and Cook County. In Section 7AA, Pequot Lakes is first with 128.6 QRF ranking points, Duluth Marshall is second with 102.9 points and MLWR is third with 108.1 points, Esko fourth with 101.4 points. The Section 7AA



SHANNA WATRIN I WATRIN 6 PHOTOGRAPHY

Rebels boys' basketball ended their regular season 14-3 and won the Polar League-Big conference. Averaging 87.8 points a game the Rebels enter into Section 7AA playoffs on Wednesday March 17 against opponent Gre enway on their home court. Shown above left to right are Seniors Carter Johnson, Mason Olson, Drew Danielson and Brady Watrin played their last regular season basketball game as a Moose Lake Willow River Rebel on March 9. Coaches are Paul Olson, Will Carlson, Paul Dewey, and Head Coach Wes Cummins.

playoffs start on Wednesday, March 17 against Greenway at 6:00 p.m. MLWR will have a home game because they are the higher seed. If they win

Wednesday's game, they will have another home game on Friday, March 19 against the winner of the Pierz vs. Virginia game. MLWR is number one

in the state in points scored in the regular season games with an average of 87.8.

Plans for summer events move ahead, tentatively

EDITOR@MLSTARGAZETTE.COM

Power in Moose Lake has been returned to normal operations after a transformer failure earlier in the month. The transformer has been fully replaced at the Moose Lake Northern Substation of the Moose Lake Power Plant.

The Moose Lake Chamber is tentatively beginning to plan summer events. Considering how other cities are proceeding is helping them make decisions about what shape events are taking. Fireworks for the annual Fourth of July display are being purchased by the City of Moose Lake. This year the city has decided to contract with Pyrotechnic Display Inc. for \$10,000 to have them fire off the display. Usually the city purchases fireworks from Precocious Pyrotechnics and has volunteers shoot them off. A bid was requested from Precocious Pyrotechnics for both fireworks and the service of firing them, this bid was

\$14,000. The city determined that the Pyrotechnic Display Inc. bid was more appropriate and went with their services. A brief discussion about planning a fundraiser to cover the increased cost for the city took place. More plans for this will be coming during future meetings.

TRAIL GRANTS

The Trunk Highway 73 Trail/School Connection project design is 90% completed. A full report on the project design is expected at the next meeting after the Minnesota Department of Transportation and Minne sota Department of Natural Resources approves the final submitted design. City Administrator Katie Bloom is working on acquiring the necessary easements for the project to begin.

Trees will be removed along Trunk Highway 73 for the beginning of construction of the Trunk Highway 73 trail project. Due to Minnesota Department of Transportation permitting

the work will be completed by March 31.

An increased price tag for the Soo Line Trail Reconstruction project was presented to the council. Increased fees for labor and equipment raised the price \$10,950. This still falls within the projected overall budget of \$200,000. The update was caused by a change in time-line from Fall of 2020 for the project construction to a new date of Spring 2021. Department of Natural Resources grant funding is being used to pay \$150,000 of the project, with a required contribution of \$50,000 from the city.

Concerns over the conflict of the MS150 bike race coinciding with construction on this project were put at rest. The MS150 will end at Hinck ley and be in the southern portion of the state this year due to COVID-19 concerns. If the project and race were to have coincided bicyclists would have been rerouted down Arrowhead Lane.

SEE CITY, PAGE 3

Moose Lake School finances latest pandemic victim

JAMIE LUND NEWS@HINCKLEYNEWS.COM

At times this year, the Moose Lake School District financial situation has looked grim.

"COVID-19 has had a significant impact on us," said Billie Jo Steen, superintendent. She explained that schools need to estimate their budgets several months in advance for the following school year, including the number of students.

"We don't know what our revenue will be for the school year until the kids show up at

our door," Steen said. The June 15, 2020 preliminary budget estimated a \$89,000 balance in the general fund based on 600 students. But due to the drop in enrollment as a result of COVID, the budget was revised in October, 2020 for 575 students. It showed a drop of \$153,644 in the general revenue budget and a \$14,981 drop for the expenditure

The result was a projected general fund deficit of \$79,479.

"The purpose of a healthy fund balance is to weather large fluctuations in student enrollment, state funding or unforeseen events such as a flood or global pandemic,' Steen said.

She clarified that the general fund is seperate from the building fund, which is funded by the sale of voter approved

"We had a budget surplus in 2019-2020," Steen said. "But we did not have a healthy fund balance.'

Moose Lake School District is not alone.

The Minnesota Department of Education released data for the 2020-2021 school year enrollment. Parents across the state made tough choices about their children's education due to the pandemic. The changes led to a roughly 2% decrease or

SEE ENROLLMENT. PAGE 2



NEWS (218) 485-4406 editor@mlstargazette.com

ADVERTISING (218)384-1855 sales@mlstargazette.com SUBSCRIPTIONS & PUBLIC NOTICES (218) 485-4406 evergreen@mlstargazette.com

CLASSIFIEDS (608) 733-8105 class@northstarmedia.net

CARLTON COUNTY COVID UPDATE

Total number of cases: 3.032 New cases last week: Barnum Cases: 219 **Moose Lake Cases:** 416 Deaths: 50 People with at least one vaccine dose: 11.472

Register to receive a vaccine through https:// mn.gov/covid19/vaccine/ connector/index.isp

Contact the Carlton County COVID-19 Hotline at (218) 499-6312

Statistics provided by Carlton County Public Health and Min-nesota Public Health. Updated

PINE COUNTY COVID UPDATE

Total number of cases: 2,864 New cases last week:

Age range of patients: 0-98 years old Deaths: 20 People with at least one vaccine dose:

6,253 Register to receive a

vaccine through https:// mn.gov/covid19/vaccine/ connector/index.jsp

Contact the Pine County COVID-19 Hotline at 320-591-1690 or public. health@co.pine.mn.us

Statistics provided by Pine County Public Health and Minnesota Public Health. Updated

Where can I get the COVID-19 vaccine?

BY MIKE GAINOR

NEWS@PINECOLINTYNEWS.COM

Options continue to open up to Pine County residents eligible to receive the COVID-19

PINE COUNTY PUBLIC HEALTH

Those interested in receiving a COVID-19 vaccine from Pine County Public Health, should first fill out and sub-mit an eligibility form (online at https://cutt.ly/ BzBsrBo).

If the submitter is eligible, they will receive an email invitation when appointments become available. At that point, the submitter will need to fill out another online form to register for an appointment, selecting and time and some health screening questions. They will not be registered for an appointment until they complete this second online form.

Priority will be given to those who live in or near Pine County. Those who do not have access to internet or email are asked to call the Pine County COVID-19 hotline at 320-591-1690 where public health staff will help individuals register or join the vaccination waiting list

WELIA HEALTH

Residents of Pine and Kanabec counties may email or call Welia Health to be added to their waiting list

• Email: COVID@ welia.org and include full name, date of birth, preferred contact information (phone or email) and county of residence. Also state whether you are or have been a Welia Health patient in the past

three years.
• Call: Pine County residents call 320-591-1620. Kanabec County residents call 320-679-6464. Leave a message stating full name, date of birth and preferred contact information (phone or email).

ESSENTIA HEALTH

Those eligible may call 833-494-0836 to schedule a vaccination with Essentia Health. Essentia Health also notes that users may utilize their MyChart accounts to make an appointment. To sign up for MyChart visit EssentiaHealth. org and click on the MyChart button in the upper right-hand corner; then click "sign up." Essentia Health -

Sandstone is located at 705 Lundorff Drive, Call them directly at 320-245-

WALMART - PINE CITY

COVID-19 vaccinations are being carried out at the Pine City Walmart (950 Evergreen Square). Before scheduling an appointment, those interested are asked to first check the most recent guidelines to make sure they are eligible. Those eligible may

register online at www. walmart.com/COVIDvaccine. For more information, the Pine City Walmart pharmacy phone number is 320-629-

THRIFTY WHITE

Those eligible may also receive vaccinations at the Thrifty White pharmacies in Hinckley (45 Lady Luck Drive; 320-384-6166) and Sandstone (707 Lundorff Dr #2; 320-245-5500).

Find out more information at the Thrifty White COVID vaccine page at https://www.thriftywhite.com/covid19vaccine where a notification wait list is also available.

VACCINE ELIGIBILITY INFORMA-TION

Those eligible to receive the COVID-19 vaccine currently include:

· Minnesotans age 65 and older

• Minnesotans 18+ with specific underlying health conditions: Sickle cell disease, Down syndrome, those in cancer treatment or immunocompromised from organ transplant, oxygen-dependent chronic lung and heart condi-

tions (COPD and CHF)
• Minnesotans with rare conditions or disabilities that put them at higher risk of severe illness

· Age 45 years and older with one or more underlying medical conditions identified by the CDC

 Age 16 years and older with two or more underlying medical conditions

• Age 50 years and old-er in multi-generational

 Food processing plant workers

· Essential frontline workers: Agricultural, airport, child care workers not previously eligible, correctional, first responders, food production/retail/service, judicial system, manufacturing, public health workers, public transit, and U.S. Postal

Historical Reflections



This week's history photo:

Do you know what is happening in this Answer to the history photo from the previous

Bennie Mohelski, Osten Berg. Dave Fury and Bob Hoppe picked up the new truck for Moose Lake Area Volunteer Fire Department in the March 11, 1982 Star-Gazette.

Sponsored by

Star-Gazette photo



ENROLLMENT: Moose Lake School adjusts budget with fewer students in mind

CONTINUED FROM PAGE 1

about 17,000 students from the 2019-2020 school year to the 2020-2021 school year, according to the data. Each student brings in an average of \$10,164 in general education monies to their school.

The biggest change is the number of students switching to home school. According to the data, home schooled students increased by 49.5% from last school year.

Steen agreed. She said many Moose Lake students switched to homeschool during the pandemic and several families with kindergarten aged students opted to wait until next school year to start. The combination of factors leaves

the district with 565 students at this time, down from the 600 the board estimated when setting the preliminary budget in 2020. The district receives roughly \$9.500 from state funding for each student attending school

Steen said the board made sever-al adjustments including one time cuts to board members salaries, which saved about \$105,000. They reduced classroom budgets and waited to replace staff unless it is necessary. When possible, a newly hired staff member was hired part time instead of full time to help keep costs down.

Teachers cannot be laid off due to contracts. Instead the administrative staff volunteered to take furloughs, including Steen. The ESSER, GEER and CARES

money the school received is narrowly targeted for specific purposes and cannot be used to make up for lost revenue, said Steen.

She said she is hopeful that the state will release extra funding to schools who are struggling.

Governor Walz has proposed a one time increase to address the issue. According to the press release, the proposal is a one time increase in the general fund resources for declining enrollment revenues of \$25 million for fiscal year 2021.

"We can plan for trends in enrollment, but we can't plan for everything," Steen said.

CLUES ACROSS

_ fi: popular genre 4. Curved shape 7. Defunct airline

10. Beverage receptacle Corporate bigwig

12. Belong to he 13. They cover cuts 15. Cost per mille

16. Walk into 19. Power-producing machine

21. Part of one's character perceived by others 23. Emotionally appealed to

24. Protected 25. Wrestling icon Okerlund

27 Muscle weaknesses 30. Chooses

57. Taxi 26. Thailand's former Republic alphabet

34. American film studio 35. Expression of satis-36. Mythical winged horse 41. Ballplayers

45. Edible seaweed 46. Chinese politician 47. Tested for fertility 50. Glove worn with

medieval armor 54. Basaltic lavas 55. Small shoaling fish 56. Surrendered

59. Potato part 60. Female sheep 61. Trouble or difficulty 62. Put into service 63. Soviet Socialist

64. 17th letter of Greek city

65. Type of student

CLUES DOWN

1. Frighten 2. Partner to corned

4. Agrees to a demand 5. Elected official

6. Navigator's tool 7. Relating to heat 8 Attractive

9. Wealthy US mer-13. Engine additive 14. A passage with access only at one end

17. Midway between northeast and east 18. Cool! 20. Brazilian NBAer 22. NW Pennsylvania 27. Young dog


28 Mimir 29. Large truck 31. The NFL's Newton 32. One and only 33. Diego, Francisco,

Anselmo 37. Julie __, actress 38. More nourishing 39. Compound

40. A small carrier attached to the side of a

motorcycle 41. Object of fear or alarm 42. Ladd. actor 43 Sacred place 44. A way to express enjoy ment 47. Trigono-

metric function 48. A team's best pitcher 49. Intersecting points 51. Roundishly shaped 52. Adam's partner 53. God of battle (Scandinavian) 58. Human hormone



Weekly Forecast

From CBS 3 Meteorologist Dave Anderson

THURSDAY Sunny Wind: NE 5-15 mph 44 30

FRIDAY Sunny Wind: S 5-15 mph 49 25

SATURDAY Sunny Wind: S 10-20 mph 54 30

SUNDAY Mostly cloudy Wind: S 10-20 mph 40% chance of rain 53

MONDAY Partly sunny Wind: S 5-15 mph 30% chance of rain 55

OBITUARIES

Darrell Ruhland

Darrell Joseph Ruhland, age 77, passed away, on Tuesday, March 9, 2021 at Quiet Oaks Hospice House, St. Augusta, Minn.



A memorial service and celebration of life will be held at 1:00 p.m. on Saturday, March 20, 2021 at St. John's Abbey, Collegeville, Minn., officiated by Bishop Ketler, his classmate while attending the seminary A celebration of life will follow from 2:00 p.m. to 4:00 p.m. An additional celebration of life service will be held in Moose Lake, Minn. in August. It is required by St. John's University that all guests

socially distance in the Abbey and wear a mask, covering their mouth and nose while on campus. Burial will be in the St. Margaret Cemetery, Minnetonka,

Darrell Joseph Ruhland was born on April 17, 1945 on their family farm in Birch Coulee Township, Minn. to Joseph and Irene (Kodet) Ruhland. Darrell played every sport and took part in every club possible at Morton High School. He attended St. John's University Seminary and while on his year of contemplation met the love of his life, Colleen. They moved to Moose Lake where he worked at the State Hospital, Regional Treatment Center, and Moose Lake Credit Union.

If you knew our dad, you would know it's difficult

to summarize him in just a paragraph. To some people, he was a jokester and loved making people laugh. To others, he was a non-stop volunteer and community builder. To more than we realized in life, he was like a second father, thoughtful caregiver, and source of strength during difficult times. He loved to support the MN Vikings, play golf, spend time with family and friends and most of all loved to watch his grandkids in their various activities and

To a world that can be cruel, he brought kindness To a world that can be so callous, he brought

And to a world that leaves so many people behind,

he brought community.

He was a husband, a son, a brother, a friend, and most of all a dad that was always there and he will

be missed each and every day.

Darrell is reunited with his wife Colleen; parents Joe and Irene; sisters, Sharon and Colleen; and brother Joseph.

Darrell is survived by his children, Craig Ruhland of Minneapolis and Kelly (Brian) Bierbaum of Avon, Minn.; grandchildren, Brandon, Brody, Mason, and Josie Bierbaum, and Kate and Joe Ruhland; siblings Dean (Elaine) Ruhland of Spicer, Minn., Joe (Kathy) Ruhland of Andover, Minn., Vicki (Keith) Passow of Duluth, Minn., Debbie (Bob) Zupke of Olivia, Minn., Mary (Mike) Neubauer of Bird Island, Minn., and Ann (Bill) Simmons of Hutchinson, Minn.

Instead of flowers the family is asking for memorials to Quiet Oaks hospice house, dementia research organizations, or organizations that help young

STAR GAZING-UPCOMING EVENTS

Star Gazing is a service to readers to publicize upcoming events and activities as space permits. Free events are given priority. If there is a charge or admission cost to the event, a paid ad is required.

March 27 12 at 2 p.m.

Fun with the Easter Bunny

The Willow River Community Club is hosting Fun with the Easter Bunny on March 27 from noon to 2 p.m. It will be a drive through event this year because of COVID-19 precautions. It will be held in the City Park (behind the Presbyterian Church). The Willow River Fire Department will be there to help out with the event.

Mondays in March

Cromwell Area Yoga at Cromwell Pavilion

Cromwell Area Yoga at the Cromwell Pavilion, will be on Mondays in March from 11 to noon. Wear comfortable clothes, come and leave masked, masks are not necessary during session. Yoga gear is provided. Cost is \$3 each to cover the rent and heating costs. Questions email Ann Markusen, markusen@ umn.edu or call 218-428-3300.

Moose Lake Senior Dining Menu

All in-house dining is cancelled until further notice.
HOME DELIVERY IS STILL AVAILABLE. Call (218) 485-4937 to place your order. Please reserve the day before.

\$4.00. Under 60: \$7.50.

There are no income guidelines. Carry-out meals available. Meals also include veggies, milk and dinner roll. Call Senior Dining 485-4937. Volunteer Drivers Needed.

Monday, March 22 - Baked Fish, Fresh Fruit

Tuesday, March 23 - Mild Buffalo or BBQ Chicken Sandwich

or BBO Alternate Fruit

Wednesday, March 24 - Hot Beef Sandwich, Fresh Fruit

Thursday, March 25 - Chicken Pasta Salad, Glazed Poppyseed Cake

Friday, March 26 - Hash Brown Egg Bake, Cinnamon Roll

Ice deteriorating quickly with recent warm weather

MINNESOTA DEPARTMENT OF NATURAL RESOURCES

The Minnesota Department of Natural Resources urges people to be extremely cautious on and around the ice. as recent warm weather has deteriorated ice conditions across the state. Some lakes already have large areas of open water and there have been reports of vehicles breaking through.

Ice thickness varies widely across the state In some places south of the Twin Cities, DNR

conservation officers already are warning people to stay off the ice. Ice conditions near shorelines and public access sites are particularly poor. All across Minnesota, ice conditions become highly variable when the weather is warm and the sun gains

"Take extra safety precautions around the ice right now," said Lisa Dugan, recreation safety outreach coordinator for the DNR Enforcement Division. "Just because a particular spot was safe yesterday – or even an hour ago – doesn't mean it is now."

Minnesota has had three ice-related fatalities so far during the 2020-2021 ice season. Nearly every year, late-season ice results in dangerous fall-throughs when people try to enjoy the ice as the weather warms.

The most effective way for people to stay safe on the ice or open water is to wear a life jacket. Anyone who

ventures onto late-season ice should wear ice picks, use a chisel and check the ice thickness frequently. They also should double the DNR's ice thickness recommendations, which apply to new, clear ice. Ice thickness varies even on the same body of water, but particularly hazardous areas tend to be around bridges, channels, culverts and streams.

For more information about ice safety, visit. www.mndnr.gov/icesafety.

CITY: Preparing for Spring

CONTINUED FROM PAGE 1

PUBLIC WORKS

Despite warmer temperatures last week a reported six homes in town are being asked to continue running water to prevent pipes from freezing. Frost depth is reported at four to five feet. The Public Works Department is working to gear up for spring. they began patching potholes town.

MOOSE LAKE POLICE DEPARTMENT

The owner of the former Moose Lake School building has been working with the Moose Lake Police Department to seal the building. Chief of Police Darren Juntunen has been working with the owner to prevent more vandalism from happening at the building. According to Juntunen during his last inspection of the building with the owner an estimated \$1 million in damages have already been done to the building.

Juntunen asked that anyone observing lights on in the building at

night to report it to the Police Department.

Community engage ment calls in the month of February increased while the number of service hours at both Minnesota Sex Offender Program and the Department of Corrections have decreased.

SANITARY SEWER LINING

Another sanitary sewer lining project is going out for bids from the city. An estimated 105 feet of clay piping with both 21 and 24 inch diameters is to be the focus of the upcoming project.

Previous lining projects have saved the city significant funds.

OTHER NEWS

Fees for peddlers licenses and farmers market rentals have been changed to a daily fee of \$20, a monthly fee of \$40 and an annual fee of \$75.

Roof repairs for the community center were approved, costing \$5,960.

Roof repairs for the Moose Lake Arena were approved, costing \$2,855.

Visit the Moose Lake Star-Gazette website. www.mlstargazette.com

Email the Moose Lake Star-Gazette, evergreen@mlstargazette.com

> Call the Moose Lake Star-Gazette office, (218) 485-4406





Needa **new**

Star-Gazette Classifieds can help you find your next job!

Sunshine, even when it rains

his month marks the one year anniversary of the COVID-19 pandemic. Even in the midst of a pandemic the sun shines in the newspaper business.



A Millennial Mile Alanea White

A year ago I was either fortunate or unfortunate enough to be rushing through a road trip vacation when states, cities and businesses started shutting down to protect residents from the virus. As I woke up in my last hotel room and got ready to drive back across the Minnesota border from Iowa, the Governor was issuing his first Stay at Home order. I couldn't have

timed things better if I tried. Even though I was miles away from my office I was still working to sort through the massive amounts of infor-

mation arriving hourly on how our world was changing. Things are still not back to the way they were just 13 months ago. I can honestly say that I am not sure if they will ever return to what "normal" used to be.

Among the many changes that have come in the last year, some of the most trying have been the way that our country, state, city, and township governments conduct their business. As doors to office buildings, town halls, and businesses closed technology opened windows.

More and more government activities moved to digital, online, and virtual formats. With these transitions came challenges, but for some it offered new opportunities to interact with governments. Ĉitizens have even more opportunities to learn about and follow the activities of their local government.

Throughout all of the changes brought on by COVID-19, specifically those changes involving the business running governments, one thing has and will remain the same. Governments from the White House in Washington, D.C. all the way to your Township Hall work for the citizens of their communities.


In 2005 the News Leaders Association launched Sunshine Week. This year from March 14 to March 20 we join in with newspapers around the country to promote open government. COVID-19 has brought changes to the way meetings are held, but it has not changed the fact that your local paper is attending them.

Every month my calendar is filled with meeting links, my email full of copies of agendas and my "go bag" is packed with spare pens, notebooks and masks. Staying safe and being present at these meetings is always a balancing act. They are always the place I go to check the pulse of the communities that the paper covers, so attendance is important.

If you haven't attended your local government meeting before I would always encourage you to attend. With the number of ways that meetings are available in these COVID times attendance has never been easier. I would encourage you to grab a snack and call in to the next meeting virtually!

Remember that the sun is always shining with your local paper, even during the storm of

Alanea White is the editor of the Moose Lake Star-Gazette. She can be reached by email at editor@mlstargazette.com



Let government know who's boss

hen government fails, it's the rare public official who says, "Oops. My fault.'

That's human nature, particu-



Sunshine Week Ken Paulson

larly for officials in the public eye who may have to run for office again. No one wants to be held directly responsible for letting the public down. Case in point

is the recent catastrophe in Texas, when unexpected winter storms left 4 million homes

without power, ruptured pipes and tainted the water supply for many.

Texas' energy grid essentially collapsed. While Texas Gov. Greg Abbott was quick to blame frozen wind turbines, the cause was much more complex than that. To truly understand how things went so terribly wrong will require time, study and research.

So, too, with the coronavirus vac-cine distribution. In this state and others, residents are frustrated with the slow rollout of vaccines. Is it poor distribution? Politics? A flawed strategy? These are literally matters of life and death.

But how do you get to the truth when public officials so rarely step up to take direct responsibility for failures?

The answer is public records. And public meetings. And access to the information that taxpayers deserve.

States throughout the country have laws that guarantee access to government records and meetings. But the details vary widely and there are many statutory exceptions. New challenges to access emerge every year in virtually

The need to fight for government transparency is reaffirmed each year during Sunshine Week, a national awareness event overseen by the News Leaders Association and keyed to the March 16 birthday of James Madison. The fourth president of the United States

drafted the Bill of Rights - including the guarantee of a free press in 1791.

That journalism connection reflects the role news media play in the free flow of information, but it unfortunately can also leave the public with a sense that Sunshine Week reflects the concerns of a single industry.

To the contrary, access to gov-ernment information is critical to every American who cares about the quality of his or her community, state and nation.

It's important to see government employees – including elected officials – as the people we hire through our tax dollars to do a good job for all of us. If you run a business or hire a contractor. you wouldn't hesitate to demand a full understanding of how some-thing went wrong. That should be exactly our relationship with government.

Getting that information, though, requires public meetings where residents can ask

SEE PUBLIC RECORDS PAGE 5

LETTER GUIDELINES

The Star Gazette welcomes letters to the editor. Letters may be emailed to editor@ mIstargazette.com mailed to Moose Lake Star Gazette P.O. Box 449, Moose Lake, MN

Letters should be typed or legibly handwritten and of no more than 250 words in length (longer letters may be edited).

To be considered for publication, all letters must be signed and include hometown and contact information for verification

purposes. Only names and hometowns will be published. Letters are published at the discretion of the editor and may be edited. Only rebuttals to previously run election-related letters will be considered for publication the week before elections. This policy also applies to endorsement of political candidates

ELECTION/POLITICAL LETTERS

Election letters endorsing or advocating

for or against a ballot measure, party or candidate will be considered paid advertising announcements. The fee is \$25 for the first 250 words, and \$0.10 per word after that. The Star Gazette has the right to reject letters which don't meet publishing standards and will determine if the letter qualifies as a paid endorsement. Paid letters will be identified with a label and may or may not appear on the opinion/ letters page.



SERVING CARLTON AND **PINE COUNTIES SINCE 1895**



SUBSCRIBE

One year subscription rates: For addresses in Carlton and Pine counties, \$34 (snowbird, \$38); For addresses outside of Pine and Carlton counties, \$40 (snowbird, \$38); foreign delivery, \$50.
*No refunds on subscriptions

CONTACT US

Northstar Media, Inc. 321 Elm Avenue, P.O. Box 449 Moose Lake, Minnesota 55767 Phone: (218) 485-4406 Fax: (218) 485-0237 www.mlstargazette.com evergreen@mlstargazette.com

STAFF Jeff Andres, Publisher

Alanea White, Editor Heidi Gustavson, Office Manager Carol Tischer, Production Cynthia Schlomka-Knauff, Billing Tahsha Lundberg, Advertising Jamie Lund, Reporter

The Moose Lake Star Gazette is published every Thursday in Moose Lake, Carlton County, Minnesota. Periodicals Postage Paid at Moose Lake, MN 55767 (USPS 519-4000) (ISSN 0746-2980) POSTMASTER: If undeliverable as addressed, please notify on form 3579 The Moose Lake Star Gazette is a publication of Northstar Media, Inc. Copyright © 2021 Northstar Media, Inc.

WRIGHT-CROMWELL NEWS: What is a trillion dollars?

IKH4PRESIDENT@HOTMAII COM

At this time of the year (MARCH), we, Tri-Community Food Shelf, will once again be participating in the Minnesota FoodShare March Campaign. This year's campaign, the 40th Annual March Campaign, runs from March 1 -April 11, 2021. This is the largest food & funds drive in the state with approximately 300 food shelves/pantries throughout the state participating each year. Every dollar Minnesota FoodShare works to secure annually from corporations, individuals, foundations & businesses goes directly into the "Food Fund" Those dollars are distributed to food shelves/pantries in mid-summer based on a food shelf's Minnesota FoodShare March Campaign participation results and on the number of individuals the food shelf serves Monies raised locally stay local. This is why we specifically ask for help now in order to help meet the needs of our neighbors struggling with food insecurity. This is NOT a matching funds opportunity!

With March being the Food Share Month, the 4th grade at Crom-well-Wright School is collecting donations for the Tri-Community Food shelf. Due to Covid-19, we are requesting only monetary donations - that means money. Donations can be made in High school advisories, the office, or any elementary classroom. Please help support our community. Checks can be made out to Tri-Community Food Shelf and sent to the Cromwell-Wright School In care of: 4th Grade, at P.O. Box 7, Cromwell,

The City of Cromwell will be holding a public meeting to inform the community about a DNR Outdoor Recreation Grant application to improve the Cromwell Pavilion Park The meeting is set for March 17, 2021 at 5:30 PM at the Pavilion. Masks and social distancing will be observed. Zoom will also be available with connecting details on the city website. Mayor Zelazny encourages anyone interested in hearing about the Project to participate.

The Bethany and Bethlehem Lutheran Churches will be open for "in-person" worship starting on Palm Sunday, March 28 and also on Easter

Sunday at their regular times

There was a pair of vehicle keys found at the school. If you have lost keys over the winter, please call to identify and claim. They have been outside for a while, as the keychain is

There are Micro-grants available now to Minnesota horse owners in need at Farm Forum. Go to their website:| farmforum.net

MAC Birdbusters trap shooting spring registration is open, but closes on March 29. When we hit 50-team members registration will be closed. See the MAC Birdbusters Facebook page for more information and links to COVID amended rules.

Finally, in the past week a 1.9 Trillion dollar government stimulus package was signed into law, but what is a Trillion dollars? Well, after doing some research, here is what I found:

A packet of one hundred, \$100 bills is less than 1/2" thick and contains \$10,000. It would fit in your pocket

100 packets of \$10,000 is one million dollars and would fit in a shoe box.

While \$1 million is quite impressive, \$100 million is more impressive. It fits neatly on a standard pallet approximately 4 feet by 4 feet by 4 feet.

A Billion Dollars would be 10 pallets of \$1,000,000.

ONE TRILLION dollars, the number we've been hearing so much about is a million million. It's a thousand billion. It's a one followed by 12 zeros. 1,000,000,000,000

And if you stacked those million dollar pallets on a large area, it would be fifty double-stacked pallets by 100 pallets. Or if you stacked a trillion, hundred dollar bills on top of each other, they would reach 6,786 miles. And now we have to realize that the USA is in debt over 27 Trillion dollars! That's a whopping 183,222 miles, or over 7.6 times around the world at the

Maybe now some of you math wizards can check out these figures, as I could be wrong, as I sometimes am. Remember I write the "Wright News" (and the "Wrong News" from time to

That's all the news from the Edge of Wright - Remember you can send me your news at jkh4president@hotmail. com or call at 218-357-2385.

Local woman fends off scam caller BY MIKE GAINOR NEWS@PINECOUNTYNEWS.COM

The voice on Judy's voicemail message was friendly, but that was just part of the trick.

A person calling himself Roy claimed that he was reaching out from Amazon customer support. He gave an employee ID number, and said the call was regarding a purchase made on Amazon for \$909.99. He gave an order number for the supposed purchase.

"If you have made this online pur-chase ... then simply hung up the call and your order will be shipped shortly to Los Angeles," he said. "But if you have not made any such transaction then immediately call [the] billing and fraud prevention department.'

And then he left a phone number. Of course, Judy knew she had never placed such an order. Something was wrong. But the story seemed like it could possible, even though she was immediately suspicious of what the caller was saying.
"It was elaborate," Judy said.

However, she knew better than to call a number that an unknown caller claimed was billing and fraud prevention. Instead, she did the smart thing. She checked her Amazon account herself online. And of course, there was no record of any transaction like the one described on the call.

But just to be sure, she also got a hold of her credit card company.
"The gal said there had been no

activity on the credit card, and the number he gave me was not an Amazon number," Judy said.
This scam has been confirmed on

sites like calldetective.net and nomorerobo.com - and the phone number that "Roy" gave Judy has been reported 56 times to the Federal Communications Commission and Federal Trade Commission.

SIGNS OF A SCAM
The Federal Trade Commission says there are four clues that a call might be

1. Scammers pretend to be from an organization you know. They might use a real name, like the Social Securitv Administration, the IRS, or Medicare, or make up a name that sounds official. Some pretend to be from a business you know, or even a charity asking for donations. They use technology to change the phone number that appears on your caller ID, so the name and number you see might not be real.
2. Scammers say there's a problem –

Scammers might say you're in trouble with the government, you owe money. Or someone in your family had an emergency. Or that there's a virus on your computer.

Some scammers say there's a problem with one of your accounts and that you need to verify some information.

Others will lie and say you won money in a lottery or sweepstakes but have to pay a fee to get it.

3. Scammers pressure you to act immediately.

Scammers want you to act before you have time to think. They might tell you not to hang up so you can't check out their story. They might threaten to arrest you, sue you, take away your driver's or business license, or deport you. They might say your computer is about to be corrupted.

4. Scammers tell you to PAY in a specific way. They often insist that you pay by sending money through a money transfer company or by putting money on a gift card and then giving them the number on the back. Some will send you a check (that will later turn out to be fake), tell you to deposit it, and then send them money.

The FTC offers these recommenda-

- Take steps to block unwanted calls and to filter unwanted text messages.
- · Don't give your personal or financial information in response to a request that you didn't expect.
- If you get an email or text message from a company you do business with and you think it's real, it's still best not to click on any links. Instead, contact them using a website you know is trustworthy. Or look up their phone number. Don't call a number they gave you or the number from your caller ID.
- Resist the pressure to act immediately. Legitimate businesses will give you time to make a decision. Anyone who pressures you to pay or give them your personal information is a scam-
- · Never pay someone who insists you pay with a gift card or by using a money transfer service. And never deposit a check and send money back to someone.
- Before you do anything else, tell someone a friend, a family member, a neighbor what happened. Talking about it could help you realize it's a

Judy said she wanted to tell her story to let others in the community know what was going on so they would know

"Hopefully nobody else got scammed by this," she said. If you have been approached by

scammers or believe you may have been scammed, report it to the FTC at https://reportfraud.ftc.gov/#/

Better broadband program kicks off in Pine County

BY MIKE GAINOR

NEWS@PINECOUNTYNEWS.COM

Government officials, business leaders, and local residents are coming together with the goal of improving broadband in Pine County.

Pine County has announced that the Blandin Foundation has chosen Pine County to participate in a 15-week program for a community team to study the broadband problem and learn the pros and cons of possible solutions.

Pine County is ranked 84th out of 87 counties in the state for broadband speed and access according to a Blandin Foundation report - better than only Yellow Medicine, Redwood and Kanabec

counties. "Much of Pine County

is served by one large national provider," the report states. "That may be a bottleneck to better access in those areas, because ... lack of competition can impact the drive for improvement."

The Pine County Board of Commissioners has made broadband one of its top priorities for 2021. Pine County Administrator David Minke pointed out that the COVID-19 pandemic has highlighted the disparity in broadband coverage and left many in the community without a reliable way to attend school remotely, work from home, or partici-

pate in their community. On Feb. 23, a special county meeting to discuss broadband with interested community members. Over 50 com-

munity members joined the meeting, and State Rep. Nathan Nelson and State Senator Jason Rarick offered their comments and support for better broadband in Pine County.

Nineteen community members have signed up for the group, including county, Mille Lacs Band, city and township officials, school staff, business leaders, media and residents.

More information can be found at the county webpage on the project: https://www.co.pine. mn.us/government/ board_of_commissioners/pine_county_community broadband initiative.php

The group hopes to have a final report for the program available

PUBLIC RECORDS: What can I do to hold government accountable?

CONTINUED FROM PAGE 4

questions. It also means access to the documents that led to a poor decision. Words on paper can be much more forthright than the dissembling of politicians.

It's critical that we hold government accountable, for better or worse. (It's also important to ac-knowledge when government leaders are doing a good job.)

How can you help? I have two suggestions. First, keep doing exactly what you're doing at

this moment. Read and

paper. Local journalists, more than anyone else, will stand up for your right to information. Facebook will not be going toe-to-toe with your mayor.

support your local news-

Second, when you believe government isn't doing its job, demand an explanation. Ask to see the documents. Attend public meetings. And above all, support legislative efforts to make government more transparent.

It's too easy for officials who have failed us to point fingers, blame the

media and wait for their side of the partisan fence to rally to their defense. We deserve better. We all pay taxes to support the work of government. We should get our money's

KEN PAULSON is the director of the Free Speech Center at Middle Tennessee State University, a lawyer and a former editor-in-chief of USA Today.

Lady Rebels win two of three games



ONNIF MIKROT I SUBMIT

Natalie Mikrot, pictured above, goes for a three point shot. Mikrot broke the all time Rebel scoring record for both boys and girls during the series of three games the Lady Rebels played last week. PEGGY GRANQUIST
EVERGREEN@MLSTARGAZETTE.COM

The Moose Lake/Willow River (ML/WR) Lady Rebels found themselves playing three games this past week against Two Harbors, Cook County, and Mesabi East. The girls took two out of three games. Natalie Mikrot broke the all time Rebel scoring record for both boys and girls overcoming the prior leader Geoff Probst.

On Monday, the Lady Rebels traveled north to Two Harbors, taking on the Agates. The Rebels started out the scoring with a Kelli Granquist pass to Maci Kukuk for the bank shot. The Agates answered to tie before the Rebels scored 7 unanswered points to lead 9-2. Two Harbors added 4 more but the Rebels again went on another 7 point run before the Agates were able to put points on the board (18-11). Two Harbors pulled within one before the Rebels slowly started to increase their lead to 38-30 at halftime.

ML/WR started out the second half with a 16-0 run before the Agates were able to score their first bucket (56-32). The Rebels furthered their lead by playing good defense that created steals and good defensive rebounding that pushed their lead to 30 points. However, the Agates were able to mount a mini comeback, pulling within 19 points as the Rebels shooting went cold. ML/WR finally broke their cold spell to maintain the 19 point lead to win the game 74-55.

Friday, March 12, ML/WR traveled to Cook County to take on the Vikings were they were able to pull out another win 78-56.

Šaturday, March 13 the Rebels traveled to Mesabi East where MIL/WR quickly found themselves down 14-2. Ella Rhoades finally broke the Rebel shooting stalemate with an old fashion 3 point shot to lift the Rebels 5-14. Natalie Mikrot hit a 3 of her own but the Giants speed, feisty play and precision shooting were just too much for the Rebels to overcome. Rebels fall to the Giants 49-71.

The Lady Rebels played one more regular season game against Cromwell in Willow River on Monday, March 15 before starting playoffs on Thursday, March 18 against a to be determined team.

MOOSE LAKE AREA REBELS ICE HOCKEY SCORES

Wednesday, March 10: MLA girls' ice hockey over Northern Lake 3-0

Thursday, March 11: MLA boys' ice hockey lost to North Shore 2-4

Goals were scored by Adam Olson and Henry Ribich. Henry Dammer was the goalie.

Friday, March 12: MLA girls' ice hockey lost to C-E-C at home 2-0 MLA girls' ice hockey lost to Chisholm-Hibbing 3-0

Saturday, March 13: MLA girls' ice hockey won at Hopkins/Park in OT 5-4 MLA boys' ice hockey lost to Duluth Marshall 8-2

Henry Dammer started the game as MLA goalie. He played the first period. He faced 20 shots and gave up 5 goals, He was pulled at the 14.42 mark in the second period after the fifth goal. Richie Balut replaced Dammer for the rest of the

AREA EVENTS

BASKETBALL PLAYOFF DATES

March 17, 19, 23, 25: MLWR boys' basketball playoffs 6:00 p.m. Section 7AA March 18, 20, 24, 26: MLWR girls' basketball playoffs 6:00 p.m. on weekdays 1:00 p.m. on Saturday Section

March 15, 17, 19, 23, 25: Barnum girls' basketball playoffs 7:00 p.m. Section 5A March 15, 18, 20, 24, 26: Barnum boys' basketball playoffs 7:00 p.m. Section 5A

HOCKEY PLAYOFF DATES

March 16, 18, 20, and 20: Section 5A boys' ice hockey tournament games 7:00 p.m. MLA play St. Francis at East Bethel on 3/16

March 16, 18, and 20: Section 7A girls' ice hockey tournament games MLA play Eveleth Gilbert on 3/16 @ 6:00 p.m. The winner plays Proctor at Proctor on 3/18 @ 6:30.

Visit the Moose Lake Star-Gazette website, www.mlstargazette.com





ERRY BULLOCK | HINCKLEY NEWS

Nova 124

NEWSPAPER ADS WORK.

7 out 0 r

newspaper readers who read an **apparel ad** took action after seeing the ad.*

THE TOP ACTIONS ARE >>>

>>> More favorable opinion of the advertiser >>> Visit advertiser's website

ALL TOGETHER NOW As our nation looks to reopen, rebound and resurge,

Nobody delivers a more engaged audience than we do. Our growth online, combined with print, is impressive as more readers turn to us for local news

Newspapers are your best investment.
We care about local.



NEWSPAPER POWER.

218-485-4406 | www.mlstargazette.com

Barnum Bomber boys' basketball begins Sections

The Barnum Bomber boys' basketball team played the Hinckley-Finlayson Jaguars on Friday, March 12. The Bombers won with a final score of 58-42. The Bombers play again during sectionals starting March 15 at 6 p.m.

DAN LINGLE | MOOSE LAKE STAR-GAZETTE

Barnum Bomber girls' win first Section match

Barnum girls' basketball team played their final regular season game against Deer River. The Lady Bombers began their sectional playoffs with a win against McGregor on March 15. They play again on March 17.

Visit the Moose Lake Star-Gazette website, www.mlstargazette.com

SUBSCRIBE to the STAR-GAZETTE! Call (218) 485-4406 today!



Pine County offering backyard compost bins, rain barrels



Rain barrels and home compost bins, like the ones shown above, are being sold by Pine County Zoning and Solid Waste.

PINE COUNTY PLANNING. ZON-ING & SOLID WASTE

Pine County is partnering with the Recycling Association of Minnesota this spring to provide a sale of home compost bins (\$66+tax) and rain barrels (\$79+tax).

Orders are due by 4:30 p.m. on Friday, April 23. Once ordered, the bins will be available for pickup at the Pine Countv Zoning Office, 1610 Building (1610 Highway 23 N, Sandstone) during

business hours from

Wednesday, April 28 through Friday, April 30. For more information, or to place an order online, go to http://recycleminnesota.org/work/ compost-bins-rain-bar-

WHY COMPOST?

Backyard composting serves as a cost-effective means to save landfill space. Landfills are expensive to operate, create environmental challenges, and are generally

undesirable land use in our communities. A 2013 study by the Minnesota Pollution Control Agency indicated that approximately 30% of Minnesota's garbage arriving at landfills consists of organic waste (food scraps, plant material, etc.). This constitutes a tremendous waste of energy, financial resources, and landfill space that could be reduced by composting at Pine County homes.

WHY COLLECT RAIN WATER?

Roofs concentrate rain water, expediting "runoff" and transpor-tation of sediment from lawns, which can cause pollution, particularly for homes near storm sewers, lakes, wetlands, and streams. Additionally, clean water is an increasingly precious commodity. Capturing rain water for slower release to lawns or gardens can save water resources.

Consider participation in this program to help protect the environment in Pine County. Contact the Pine County Solid Waste Department at 320-216-4220 for questions on the program.

Visit the Moose Lake Star-Gazette website. www.mlstargazette.com

Email the Moose Lake Star-Gazette, evergreen@mlstargazette.com Call the Moose Lake Star-Gazette office, (218) 485-4406

Deadline for the Star-Gazette is Monday at 3 p.m. Deadline for the Evergreen Shopper is Tuesday at 3 p.m.





Everyone home safe.

Work has begun on the replacement of Line 3 in Minnesota - bringing jobs and economic benefits to local communities along the route.

Keeping communities, our employees and contractors safe is our top priority.

You will see increases in truck traffic, heavy equipment and more people around town. For your safety and the safety of others, please use caution when driving near construction activities and do not enter our work areas.

We are following robust COVID-19 Safe Work Protocols and practicing strict construction safety procedures to ensure everyone arrives home safe. Our employees and contractors are advised to follow local COVID-19 guidelines while in your community.

We thank you for your understanding and cooperation.

For more information, visit enbridge.com/line3US





8 MOOSE LAKE STAR GAZETTE MARCH 18, 2021

Pandemic redefines 'public' access to government meetings

It wasn't long ago when a "public meeting" of the city council or state legislature meant the general public could show up to watch and, quite often, speak about proposals and perceived problems.

The coronavirus pandemic has put an end to that in many places, perhaps permanently al-tering the way the American public interacts with government. A year after COVID-19

triggered government shutdowns and crowd limitations, more public bodies than ever are livestreaming their meetings for anyone to watch from a computer, television or smartphone. But in some cases, it's become harder for people to actually talk with their elected officials.

An Associated Press survey of state legislatures found that most no longer allow people inside their chambers to observe, and some still do not allow people to testify remotely at committee hearings where legislation is shaped. At some city council meetings convened remotely, the only avenue for public input is a written comment.
"In a way, this is kind of

helping move us toward a country where citizens can be more involved in their government through Zoom, and that's a good thing," said David Cuillier, an associate journalism professor at the University of Arizona who is president of the National Freedom of Information Coalition.

But overall, he said, the pandemic "has created more problems" for public $over sight \ of \ government.$

All 50 state legislatures already provided video or audio of their floor

sessions before the pandemic. The Missouri and North Carolina senates currently are the only chambers offering just audio, which can make it difficult for listeners to recognize the speakers.

As a result of the pandemic, all legislative chambers now also provide live audio or video feeds of at least some committee hearings. A growing number are archiving those files for people to access on demand, according to the National Conference of State Legislatures.

But the AP survey found that 13 legislative chambers in eight states - Alabama, Arkansas, Iowa, Indiana, Louisiana, Missouri, Nebraska and Ohio - still do not allow people outside the Capitol to testify remotely by phone or video during committee hearings. Most of those chambers

let the public attend hearings in-person, but some people have been reluctant to do so because of COVID-19. "I won't send any person into that Capitol

right now, no matter how important the issue is. It's just not safe," said Jen Bersdale, executive director of the nonprofit advocacy group Missouri Health Care for All, which scrapped its in-person lobbying day at the Capitol.

Bersdale helped organize a letter from about three dozen organizations urging Missouri lawmakers to allow remote testimony at hearings and make themselves available for video or phone calls with people who do not want to enter the building.

The Republican-led Missouri Senate does not allow remote testimony. The GOP-led House adopted a rule this year

leaving the decision to each committee. But approval must be granted at least one committee hear ing in advance, which could be a full week based on typical schedules. So far, only a few of the four dozen House committees have used the option.

Democratic state Rep. Tracy McCreery said she fears the lack of remote testimony is "shutting down public voices

'It feels like it's just legislators and lobbyists, and I really miss just talking to Missourians that aren't getting paid to be in that building," she said.

The Arizona House also leaves it up to committee chairs to decide whether to allow remote testimony. But anyone wanting remote access to hearings first must go to the Capitol to register.

Republican Rep. John Kavanagh, chairman of the House Government and Elections Committee, initially refused to let the public testify remotely at his hearings because he feared getting overloaded with witnesses from oth-er states. He later allowed it after he saw that virtual testimony worked fine in other committees.

But Kavanagh remains concerned that interest groups could game the system by lining up scores of people to provide video testimony.

'The problem, of course, is not hearing what people have to say. It's getting a grossly distorted representation of people's views because certain organized groups totally dominate the input," Kavanagh said.

When the coronavirus emerged last year, some local governments and court systems struggled with how to allow public access while still comply ing with orders that prohibited or significantly



In this Feb. 10, 2021, file photo, Carmen Senski, monitors a Zoom meeting of the Virginia House Appropriations Committee at the Capitol in Richmond, Va. A year after COVID-19 triggered government shutdowns and crowd limitations, more public bodies than ever are livestreaming their meetings for anyone to watch from a computer, television or smartphone. But in some cases, it's become harder for people to actually talk with their elected officials.

limited in-person gatherings. The result was that some initial actions were taken in secret.

Many courts have since expanded their use of virtual hearings, especially for pretrial motions and bail determinations. Inmates have appeared by video from jails and attorneys from their offices or homes. The remote hearings have saved travel time for lawyers and jail staff.

"If tomorrow COVID were cured, would we still continue with virtual hearings? Well, probably, yeah," said Bill Raftery, a senior analyst at the National Center for State Courts.

Though some states already allowed officials to participate remotely in meetings, most states had to change or suspend their open-meeting requirements to accommodate coronavirus precautions.

Washington Gov. Jay Inslee, for example, prohibited in-person government meetings

unless they limit capacity, keep attendees at least 6 feet apart and require masks. The Democratic governor's order also requires the public to be able to listen remotely by telephone.

Legislation by Rep. Gerry Pollet, a Democrat, would put the remote public-access provisions into state law, require more entities to post their meeting agendas online and require that the public be given a chance to comment at any regular meetings — remote or live where final actions are taken.

"It's been very much of a surprise to people to learn (during the pandemic) that there is no right under the state open-meetings act for the public to comment at public meetings," Pollet said.

The California city of Redlands, east of Los Angeles, used to allow people attending its meetings to publicly speak about issues. Since the pandemic, the council has held virtual meetings that

are livestreamed on its website. The public can watch but can no longer speak. Instead, the city clerk reads aloud any written public comments received at least 24 hours in advance of a meeting. Late comments are added to a packet of materials for council members but not audibly shared.

The written-only format often has drawn more commenters than the in-person meetings did, said City Clerk Jeanne Donaldson.

But Ross French's comment, which criticized the "temper tantrum" of a councilman, wasn't read aloud because he sent it several hours after the deadline. That left him disappointed. Tone, inflection and emotion of-ten get lost when thoughts are not personally spoken, he said.

When someone else is reading your copy," said French, a digital communications manager at a local university, "it's never going to be exactly how you intended it."

Better broadband program kicks off in Pine County

BY MIKE GAINOR NEWS@PINECOUNTYNEWS.COM

Government officials, business leaders, and local residents are coming together with the goal of improving broadband in Pine County.

Pine County has announced that the Blandin Foundation has chosen Pine County to participate in a 15-week program for a community team to study the broadband problem and learn the pros and cons of possible solutions.

Pine County is ranked 84th out of 87 counties in the state for broadband speed and access according to a Blandin Foundation report - better than only Yellow Medicine, Redwood and Kanabec counties

"Much of Pine County

is served by one large national provider," the report states. "That may be a bottleneck to better access in those areas, because ... lack of competition can impact the drive for improvement."

The Pine County Board of Commissioners has made broadband one of its top priorities for 2021. Pine County Administrator David Minke pointed out that the COVID-19 pandemic has highlighted the disparity in broadband coverage and left many in the community without a reliable way to attend school remotely, work from home, or participate in their commu-

On Feb. 23, a special county meeting to discuss broadband with interested community members. Over 50 community members joined the meeting, and State Rep. Nathan Nelson and State Senator Jason Rarick offered their comments and support for better broadband in Pine County.

Nineteen community members have signed up for the group, including county, Mille Lacs Band, city and township officials, school staff, business leaders, media and residents.

More information can be found at the county webpage on the project: https://www.co.pine. mn.us/government/ board_of_commission-ers/pine_county_community_broadband_initiative.php

The group hopes to have a final report for the program available by July 2021.



Hope Lutheran Church participates in FoodShare March Campaign

On March 16, 2021 the congregation of Hope Lutheran Church, Moose Lake presented a check in the amount of \$2,000 to the Moose Lake Food Shelf. March is Minnesota Food-Share Campaign month, donations made to participating food shelves will be counted toward a program that collects and distributes funding for food shelves throughout the year. Donations made between March 1 to April 11 are counted in a system that distributes funds based on donations during this time frame.

Pictured are Pat Olson, member of the Hope Lutheran Church Endowment Committee, JoAnne Bislow, representative of the Food Shelf and Pastor Matthew Cordes.

'Duck Duck Orange Truck' named northeast's new snowplow



Carlton County now has a snowplow with the name 'Duck Duck Orange Truck' on the roads after a naming contest held by the Department of Transportation.

STAFF REPORT

NEWS@PINECOUNTYNEWS.COM

The votes are in. And the winner for Carlton County -and the rest of northeastern Minnesota – is: "Duck Duck Orange Truck."

The Minnesota Department of Transportation recently held its first-ever "Name A Snowplow" contest, and received a blizzard of votes - a total of 122,435 votes in the statewide contest.

One snowplow from each district received a new moniker. Residents of District 1 – which includes Pine. Aitkin, Carlton, Cook, Itasca, Koochiching, Lake and St. Louis counties - cast the third-highest number of votes in the contest.

And, in the end, those District 1 voters chose "Duck Duck Orange

According to MnDOT, the winning names, in order of vote totals, and their future homes are:

 Plowy McPlowFace – Metro District

• Ope, Just Gonna Plow Right Past Ya – District 4

· Duck Duck Orange Truck -District 1

- Plow Bunyan District 2
- Snowbi Wan Kenobi District 6 • F. Salt Fitzgerald – District 7
- Darth Blader District 3
- · The Truck Formerly Known As

Plow - District 8 "We are amazed by the number of creative name suggestions people proposed," said Commissioner Margaret Anderson Kelliher. "We thank everyone for their votes and participation in this fun contest, and through the process, becoming more aware of our snowplows, the tireless women and men who operate them, and the work necessary to keep our roads safe.'

Kelliher said that the agency invited people to submit creative ideas for snowplow names in mid-December, and received more than 22,000 name ideas which were then narrowed down bu staff by considering several factors, including how creative or unique the name was, whether it would be understandable or identifiable to broad audiences, and the frequency of submissions.

Other outstanding entries included: Ain't Snow Stopping Us Now, Buzz Iceclear, Edward Blizzardhands, Fast and the Flurry Less, Frosty the Snowplow and Plowabunga.

MnDOT reported that they will share additional information on its social media pages once the snowplows have officially been named and are at work on roads across

SUBSCRIBE to the STAR-GAZETTE! Call (218) 485-4406 today!



PUBLIC NOTICES. CONTINUED ON PAGE 10

CARLTON COUNTY BOARD OF COM-SSIONERS REGULAR MEETING HELD ON FEBRUARY 9, 2021

The proceedings, in their entirety, are on file and open for public inspection during regular working hours in the Auditor's Office and are also posted on the Carlion County website at: co.carlton.mr.us
Present: Fennen (by video), Bodie,
Proulx, Thell, and Peterson. Absent: None
The County Auditor/Treasurer stated that due to the COVID-19 pandemic and the

The County Auditor/Treasurer stated that due to the COVID-19 panetic and the related peace-time emergency declaration an in-person meeting was not practical or prudent and declared that necessary conditions were met for remote participation. Bodie by Theil all yea, to approve the Agenda as amended.

Benner by Peterson all yea, to approve the Minutes of the January 25, 2021, Adjourned Board Meeting.

Steve Terhalle presented four Emergency Medical Services (EMS) awards. Members of the AFSME unity presented of the AFSME unity of the AFSME May 9, 2021.

May 9, 2021.

Bodie by Thell all yea, to approve a reorganization plan for the Carlton County Transfer Station.

Thell by Brenner all yea, to entering into a Delegation Agreement by and between Carlton County and the State of Minnesota, acting through its Department of Natural

acting through its Department of Natural Resources.

Brenner by Theil all yea, authorize the County Auditor to sell the tax forfeited parcel identified as 06-045-2540 to the Cyd Cloquet pursuant to Minnesotu Statutes 282. Peterson by Theil all yea that the City of Moose Lake is seeking to apply for Local Road Improvement Program (LRIP) Grant and Carlino County agrees to act as the sponsoring agency and fiscal agent on behalf of the City of Moose Lake. Peterson by Theil all yea that the City of Worshall intends to apply for Local Road Improvement Program (LRIP) and County of Carlino agrees to act as fiscal agent to healf of the City of Worshall.

Brenner by Peterson all yea votes to approve that Carlino County enter into MnDOT Agreement No. 1045836 with the State of Minnesota and Department of

State of Minnesota and Department of

State of Minnesota and Department of Transportation.

Thell by Brenner all yea, to enter into the Transportation and agreement with the Commissioner of Transportation prescribing the terms and conditions of said federal all participation as set forth and contained in "Minnesota Department of Transportation MinDOT Contract Number 1046084.

Peterson by Benner all yea, to approve entering into a Ripport Property Lease Agreement with Andrew Johnson.

Bodie by Benner all yea, to approve the 2020 Policy Committee Year-End Report.

Bodie by Brenner all yea, to approve the 2020 Management Team Year-End

Report.

Brenner by Bodie all yea, to approve Budget Amendment Request Form updates. Brenner by Peterson all yea, to approve a Letter of Engagement setting forth the

a Letter of Engagement setting forth the details of an agreement for annual audit services with the Office of the State Auditors. Brenner by Bodie all yea, to approve the payment of up to \$300 to Hebert-Kennedy VFW Post 3979 of Claquet and American Legion Post 3979 of Claquet and American Legion Post 3979 of Claquet and American Legion Post 3979 of Claquet and Services Costs. Brenner by Common and Up and Post 3979 of Claquet and Departices Costs. Brenner by forest civility the Minnesota Department of Voterans Affairs (MDVA) to conduct the Courtly Veterans Service Office Operational Enhancement Grant Program

Brenner by Peterson all year to accept Brenner by Peterson all yea, to accept the Northeastern Minnesota Community Implementation Hub Collaborative grant from the Northland Foundation in the amount of \$50,000.

Bodie by Brenner all yea, to approve application for a Northland Foundation.

Application for a Normand Foundation Minnesota Department of Education Governor's Emergency Education Relief (GEER) Fund Grant.

Fund Grant.

Brenner by Bodie all yea to accept
the expenditure listing for December 2020.

The Economic Development Director
presented an update on CARES Act grant

ations. Bodie by Brenner all yea, to return to Bodie by Brenner all yea, that this

LeeAnn Purcell Carlton County Auditor's Department

(Published in the Moose Lake Star-Gazette on March 18. 2021)

NOTICE OF MORTGAGE FORECLOSURE SALE

THE RIGHT TO VERIFI-CATION OF THE DEBT AND IDENTITY OF THE ORIGINAL CREDITOR WITHIN THE TIME PROVIDED BY LAW IS NOT AFFECTED BY THIS ACTION.

NOTICE IS HEREBY GIVEN that default has occurred in conditions of the following described

mortgage: DATE OF MORTGAGE: No-

vember 2, 2015 MORTGAGOR: Dorothy M. Collette, unmarried.
MORTGAGEE: U.S. Bank

National Association

DATE AND PLACE OF RE-CORDING: Recorded November 30, 2015 Carlton County Recorder. Document No. A000465913 ASSIGNMENTS OF MORT-

GAGE: NONE TRANSACTION AGENT:

NONE

TRANSACTION AGENT'S MORTGAGE IDENTIFICATION NUMBER ON MORTGAGE:

LENDER OR BROKER AND MORTGAGE ORIGINATOR STATED ON MORTGAGE: U.S. Bank National Association

RESIDENTIAL MORTGAGE SERVICER: U.S. Bank National

Association
MORTGAGED PROPERTY

ADDRESS: 919 Maple Avenue, Moose Lake, MN 55767 TAX PARCEL I.D. #: 21-

LEGAL DESCRIPTION OF

SITUATED IN THE COUN-TY OF CARLTON, STATE OF MINNESOTA, TO-WIT: LOT 8 EXCEPT THE NORTH 50 FEET THEREOF AND LOT 9 BLOCK 2 SOUTHTOWN ACCORDING TO THE PLAT THEREOF ON FILE AND OF RECORD IN THE OFFICE OF THE COUNTY RE-CORDER IN AND FOR CARL-TON COUNTY MINNESOTA.

COUNTY IN WHICH PROP-ERTY IS LOCATED: Carlton

ORIGINAL PRINCIPAL AMOUNT OF MORTGAGE: \$40,000.00

AMOUNT DUE AND CLAIMED TO BE DUE AS OF DATE OF NOTICE, INCLUDING TAXES, IF ANY, PAID BY MORT-GAGEE: \$43,016.26

That prior to the commencement of the mortgage foreclosure proceeding Mortgages/Assignee of Mortgagee complied with all notice requirements as required by statute; That no action or proceeding has been instituted at law or otherwise to recover the debt secured by said mortgage, or any part thereof.

PURSUANT to the power of sale contained in said mortgage. the above described property will be sold by the Sheriff of said

county as follows: DATE AND TIME OF SALE: November 12, 2019 at 10:00

PLACE OF SALE: Sheriff's Office, Law Enforcement Center, 2nd Floor, Carlton, MN 55718-

to pay the debt then secured by said Mortgage, and taxes, if any, on said premises, and the costs and disbursements, including attorney's fees allowed by law subject to redemptions within six (6) months from the date of said sale by the mortgagor(s), their personal representatives or assins unless reduced to Five (5) weeks under MN Stat. §580.07

TIME AND DATE TO VA-CATE PROPERTY: If the real estate is an owner-occupied, sin-gle-family dwelling, unless otherwise provided by law, the date on or before which the mortgagor(s) must vacate the property if the mortgage is not reinstated under section 580.30 or the property is not redeemed under section 580.23 is 11:59 p.m. on May 12, 2020, unless that date falls on a weekend under MN Stat. Secs.

580.07 or 582.032 MORTGAGOR(S) RE-LEASED FROM FINANCIAL OBLIGATION ON MORTGAGE:

THE TIME ALLOWED BY LAW FOR REDEMPTION BY THE MORTGAGOR, THE MORTGAGOR'S PERSONAL REPRESENTATIVES OR AS SIGNS, MAY BE REDUCED TO FIVE WEEKS IF A JUDICIAL ORDER IS ENTERED UNDER MINNESOTA STATUTES, SECTION 582.032. DETERMINING, AMONG OTHER THINGS, THAT THE MORTGAGED PREMIS-ES ARE IMPROVED WITH A RESIDENTIAL DWELLING OF LESS THAN FIVE UNITS. ARE NOT PROPERTY USED IN AG RICULTURAL PRODUCTION. AND ARE ABANDONED.

Dated: September 12, 2019 U.S. Bank National Asso-

Mortgagee/Assignee of Mort-

USSET, WEINGARDEN AND LEIBO, P.L.L.P.

Attorneys for Mortgagee/ Assignee of Mortgagee 4500 Park Glen Road #300 Minneapolis, MN 55416

(952) 925-6888 17-19-007341 FC THIS IS A COMMUNICA-TION FROM A DEBT COLLEC-

NOTICE OF POSTPONEMENT OF MORTGAGE FORECLO-SURE SALE

Pursuant to the provisions of Minnesota Statutes 580.07, the foregoing foreclosure sale is postponed until June 23, 2020, at 10:00 AM at the Sheriff's Office Law Enforcement Center, 2nd Floor Carlton MN 55718-0530 in said county and state

Dated: April 13, 2020 U.S. Bank National Asso-

Mortgagee/Assignee of Mort-USSET, WEINGARDEN AND

LIEBO, P.L.L.P. Attorneys for Mortgagee

4500 Park Glen Road #300 Minneapolis, MN 55416 (952) 925-6888 17-19-007341

THIS IS A COMMUNICA-TION FROM A DEBT COLLEC-

NOTICE OF POSTPONE-MENT OF MORTGAGE FORECLOSURE SALE

Pursuant to the provisions of Minnesota Statutes 580.07, the foregoing foreclosure sale is postponed until August 4, 2020, at 10:00 AM at the Sheriff's Office, Law Enforcement Center,

2nd Floor, Carlton, MN 55718-0530, in said county and state. Dated: June 24, 2020

U.S. Bank National Asso-Mortgagee/Assignee of Mort-

gagee USSET, WEINGARDEN AND

LIEBO, P.L.L.P. Attorneys for Mortgagee

Assignee of Mortgagee 4500 Park Glen Road #300 Minneapolis, MN 55416 (952) 925-6888

17-19-007341 THIS IS A COMMUNICA-TION FROM A DEBT COLLEC-

NOTICE OF POSTPONE-MENT OF MORTGAGE FORECLOSURE SALE

Pursuant to the provisions of Minnesota Statutes 580.07, the foregoing foreclosure sale is postponed until October 13, 2020 at 10:00 AM at the Sheriff's Office, Law Enforcement Center, 2nd Floor, Carlton, MN 55718-0530, in said county and state.

Dated: August 5, 2020 U.S. Bank National Asso-

Mortgagee/Assignee of Mortgagee

USSET, WEINGARDEN AND LIEBO, P.L.L.P.

Attorneys for Mortgagee/ Assignee of Mortgagee 4500 Park Glen Road #300 Minneapolis, MN 55416 (952) 925-6888

17-19-007341 THIS IS A COMMUNICA-TION FROM A DEBT COLLEC-

NOTICE OF POSTPONEMENT OF MORTGAGE FORECLO-SURE SALE

Pursuant to the provisions of Minnesota Statutes 580.07, the foregoing foreclosure sale is postponed until January 19, 2021 at 10:00 AM at the Sheriff's Office, Law Enforcement Center, 2nd Floor, Carlton, MN 55718-0530, in said county and state.

Dated: October 14, 2020 U.S. Bank National Asso-

Mortgagee/Assignee of Mortgagee USSET, WEINGARDEN AND

LIEBO, P.L.L.P. Attorneys for Mortgagee/ Assignee of Mortgagee 4500 Park Glen Road #300 Minneapolis, MN 55416

(952) 925-6888

17-19-007341

THIS IS A COMMUNICA-TION FROM A DEBT COLLEC-

NOTICE OF POSTPONE-MENT OF MORTGAGE FORECLOSURE SALE

Pursuant to the provisions of Minnesota Statutes 580.07. the foregoing foreclosure sale is postponed until March 2, 2021, at 10:00 AM at the Sheriff's Office, Law Enforcement Center, 2nd Floor, Carlton, MN 55718-0530, in said county and state.

Dated: January 22, 2021 U.S. Bank National Asso-

Mortgagee/Assignee of Mort-

gagee USSET, WEINGARDEN AND LIEBO, P.L.L.P.

Attorneys for Mortgagee/ Assignee of Mortgagee 4500 Park Glen Road #300 Minneanolis MN 55416

17-19-007341 THIS IS A COMMUNICA-TION FROM A DEBT COLLEC-

NOTICE OF POSTPONE-MENT OF MORTGAGE FORECLOSURE SALE

Pursuant to the provisions of Minnesota Statutes 580.07, the foregoing foreclosure sale is postponed until April 20, 2021, at 10:00 AM at the Sheriff's Office, Law Enforcement Center, 2nd Floor, Carlton, MN 55718-0530, in said county and state.

Dated: March 11, 2021 U.S. Bank National Asso-

Mortgagee/Assignee of Mort-

gagee USSET, WEINGARDEN AND LIEBO, P.L.L.P.
Attorneys for Mortgagee/

Assignee of Mortgagee 4500 Park Glen Road #300 Minneapolis, MN 55416 (952) 925-6888

17-19-007341 THIS IS A COMMUNICA-TION FROM A DEBT COLLEC-

(Published in the Moose Lake Star-Gazette on March 18.

10 MOOSE LAKE STAR GAZETTE MARCH 18, 2021

DISTRICT COURT Court File No. 09-JV-21-15

IN RE THE CHILDREN OF: Dawn Marie Saarela and Barry Steven

TO: Barry Steven Martin
A Termination of Parental Rights Petion was filed with the Court on February
23, 2021, alleging Termination of Parental
Rights. The Court has set April 13, 2021 a
900 am, as the date and time, at the Carlton
County Courthouse in Carlton, Minnesotta,
as the place, for the AdmitDerny hearing to
be held in the above-entitled matter.
YOU.ARE HEREBY SUMMONED AND
RECUIRED to appear before this Court on
that date at asid hearing.
PLEASE TAKE NOTICE: That the
hearing will be held for the purpose of

that date at said hearing.
PLEASE TAKE NOTICE: That the hearing will be held for the purpose of determining whether he child(ren) jadre in need of protection or services and/or termination of parental rights should be granted in accordance with Minnesota law. Failure to appear may result in a finding of contempt of the Courts order to appear or the issuance of a warrant for the arrest of that person summoned or both. Failure to appear may also result in the Court conducting the hearing in your absence and the hearing may result in an order granting the relief requested in the petition including an order to terminate your parental rights to the child(ren) or an order transferring legal and physical rights of your child(ren) to another adult.
If the Court finds that grounds exist for the petitions, the Court could Determinate your parental rights, then order any services or other conditions deemed necessary to correct the conditions that lead to the child(ren) protection finding.

These services and conditions could necessary to correct the conditions the correct and conditions could necessary to correct the conditions that lead to the child(ren) protection finding.

include but are not limited to foster care, transfer of custody or termination of pa-

include but are not limited to foster care, transfer of custody or termination of parental rights.

In connection with these proceedings, you have the following rights: 1) To be represented by a lawyer at all stages of the proceedings. If you cannot afford a lawyer, our are entitled to have a lawyer appointed for you at county expense. 2) To introduce evidence at the hearing. 3) To cross examine evidence at the hearing. 3) To cross examine the properties of the hearing. 3) To cross examine the preparer of such report. 5) To obtain a transcript of the revidence, to resolve the transcript of the proceedings, if you request that they be recorded. 6) To appeal decisions of the juvenile count. 7) To have subponess issued by the count on your behalf requiring he attendance and testimony of withesess.

The child(ren) hashave the same rights in connection with proceedings that you do except that a lawyer will automatically be appointed by the court to represent the child(ren), without repared to weather the child(ren), and parents can afford to retain a lawyer, you would be heard of the proceedings of the proceedings and parents can afford to retain a lawyer, you would be heard of the proceedings of you will be heard of the proceedings.

a lawyer.

If you desire to retain a lawyer, you should do so immediately, so you will be should do so immediately, so you will be ready at the hearing. If you desire to be represented by a lawyer, but cannot afford the cost, you must immediately notify the court that you want an appointed lawyer. Dated: March 3, 2021 /s/ Janine Morrison

Janine Morrison
Deputy Court Administrator

(Published in the Moose Lake Star-Gazette on March 18, 25, April 1, 2021)

Carlton County Transport

The Carlton County Transportation Department will receive bids for the following project(s): SAP 009-603-036. The bids must be submitted electronically to bidVAULT at https://bidvault.mn.uccs.com before April

STATE OF MINNESOTA CARLTON COUNTY

12, 2021, 10:00 AM CST. The majority of the work on this project involves City of Cloquet sanitary sewer and water main utility improvements, Carlton County storm sewer Cioquis santiay siever and valer frain tuilly improvements, Carlton Courly storm sewer improvements, curb and gutter, ADA compain an pedestrian ramps, sidewalk and shared to the pedestrian ramps, sidewalk and shared to the pedestrian santial sign panels. The Proposal and Specifications and the Plans are available at the Department's One-Of-fice website at https://incentifice ocartion.mu.sioneoffice. After an acceptable audit of the bids received, a recommendation for award to the lowest responsible bidder will be presented to the Carlton Courty Board of Commissioners at the Courty Board of Commissioners at the Courty Board Meeting, 1830 Courty Road of J. Carlton MN, on April 13, 2021, 8:30 AM CST.

(Published in the Moose Lake Star-Gazette on March 18, 25, April 1, 2021)

ASSESSMENT NOTICE Important Information Re-

garding Property Assessments This may affect your 2022

property taxes
The Board of Appeal and Equalization for the Township of Moose Lake will meet on 04/28/21, 1 PM, at Moose Lake City Hall. The purpose of this meeting is to determine weather property in the jurisdiction has been properly valued and classified by the assessor.

If you believe the value or classification or your property is incorrect, please contact your assessor's office to discuss your concerns, If you disagree with the value or classification after discussing it wiht your assesor, you may appear before the local board of appeal and equalization. The board will review your assessments and may make corrections as needed. Generally, you must appeal to the local board before appealing to the county board of appeal and equalization.

No complaint that another person is assessed too low will be acted upon until the person so assessed, or his agent, shall have been notified of such com-

Given under my hand this 25th day of January, 2021

/s/ Gail Lundgren Clerk of the town of Moose

(Published in the Moose Lake Star-Gazette on March 18, 25, 2021)

STATE OF MINNESOTA COUNTY OF CARLTON

DISTRICT COURT SIXTH JUDICIAL DISTRICT

SUMMONS

IN BE THE CHILDREN OF Laurie Marie Misquadace Jerrad and Chester G. Addison, Jr.,

tion was filed with the Court on December 14, 2020, alleging Termination of Parental Rights. The Court has set April 6, 2021 at 10:15 a.m. as the date and time, at the Courthouse in Carlton, Minnesota, as the place, for a hearing to be held in the Sidilows. Chester George Addison Jr.

above-entitled matter.
YOU ARE HEREBY SUMMONED AND
REQUIRED to appear before this Court on

date at said hearing. PLEASE TAKE NOTICE: That the

PLEASE TAKE NOTICE: That the hearing will be held for the purpose of determining termination of parental rights in accordance with Minnesota Law. Failure to appear may result in a finding of contempt of the Courts order to appear or the issuance of a warrant for the arrest of that person summoned or both.

that person summoned or both.

Failure to appear may also result in
the Court conducting the hearing in your
absence and the hearing may result in an
order granting the relief requested in the
petition including an order to terminate your
parental rights to the child(ren) or an order
transferring load and project in the period of the pe transferring legal and physical rights of your

transerring regal and physical rights of your child(ren) to another adult. If the Court finds that grounds exist for the petitions, the Court could Determine that the child(ren) is/are in need of protection or services and then order any services or other conditions deemed necessary to correct the conditions that lead to the child(ren)

orner conditions center on ecossary to cor-rect the conditions that lead to the child(en) protection finding.

These services and conditions could include but are not limited to foster care, transfer of custody or termination of pa-rental rights.

In connection with these proceedings, you have the following rights: 1) To be represented by a lawyer at all stages of the proceedings. If you cannot afford a lawyer, ou are entitled to have a lawyer appointed for you at county expense. 2) To introduce evidence at the hearing. 3) To cross scamine witnesses testifying against the child(rein.¹4) To inspect any report filled with the Court, and if it is admitted in evidence, to cross examine the preparer of surfeport. 51 To obtain a transcript of the proceedings, if you request that they be recorded. 5) To appeal decisions of the juvenile court. 7) To have subpoenas issued by the court on your behalf requiring issued by the court on your behalf requiring

of the juvenile court. 7) To have subpoenas issued by the court on your behalf requiring the attendance and testimony of witnesses. The child(ren) hashave the same rights in connection with the proceedings that you do expect that a lawyer will automatically be appointed by the court to represent the child(ren), without regard to whether the child(ren) and parents can afford to retain

lf you desire to retain a lawyer, you In you desire to retain a lawyer, you should do so immediately, so you will be ready at the hearing. If you desire to represented by a lawyer, but cannot afford the cost, you must immediately notify the court that you want an appointed lawyer. Dated: March 5, 2021. A Jaan Mordison Deputy Court Administrator

(Published in the Moose Lake Star-Gazette on March 11, 18, 25, 2021)

STATE OF MINNESOTA

STATE OF MINNESS...
CARLTON COUNTY
SIXTH JUDICIAL DISTRICT
Court File Number: 09-JV-20-151
Case Type: Juvenile

Affidavit of Diligent Efforts to Locate Parent and Order for Service By Publication

In the Matter of the Welfare of the Id(ren) of: Laurie Marie Misquadace, Jerrad Ojib-way, and Chester G. Addison, Jr.,

STATE OF MINNESOTA)
) SS

COUNTY OF Carlton)
CCPHHS Child Protection, states the

Nour affiant is employed by Carlton County Social Services and has attempted to locate the parent in the above-captioned matter.

3/2/21

417 3rd Street, Cloquet, MN 55720

417 3rd Street, Clouquet, MN 55720

417 3rd Street, Cloquet, MN 55720

417 3rd Street, Cloquet, MN 55720 417 3rd Street, Cloquet, MN 55720

417 3rd Street, Cloquet, MN 55720

6. Your affiant's efforts to locate the above-named parent have been unsuccessful and affiant respectfully requests that service upon this parent be made by publication and a copy be mailed to the last known address. FURTHER YOU AFFIANT SAYETH NOT.

I Goclare nous Al-HANT SAYETH NOT.
I declare under penalty of perjury that everything I have stated in this document is true correct. Minn. Stat. § 368.116.
/s/ Jody Messner

is Jody Messner

For Carlton Country Public Health and Human Service

ORDER

Based upon the foregoing Affidavit of Diligent Efforts, this Court hereby orders publica on the above-referenced matter and that a copy be mailed to any last known address

Child Support 3/2/21

Other Parent 3/2/21

[list relationship] Internet Search 3/2/21

Dated: March 3, 2021 /s/ Robert Macaulay

3/2/21

3/2/21

Telephone

The name and birth date of the arent who is the subject of this affidavit as follows:

3. The last known address on record

2711/1980
3. The last known address on record for this parent, for purposes of meeting the requirements for publication, is as follows: 859 Amoretit St. Lander, WY 8250 wing process, your affairs has confirmed that this address is not the continuous to the continuous continu

Address on Record SSIS/CSIS 2/24/21 859 Amoretti St

| Last known Court | Social Service | Lander, WY |
| 82520 | Record | Records | MAXIS | 2/24/21 | 859 Amoretti St

Last known Court
[Economic Assistance Lander, WY

[Economic Assistance Land Second Record QA MFIP] Pine City, MN 55063

Courty 2/24/21 859 Amoretti St Parental Fee Unit Lander, WY 82520

Corid Child Support 2/24/21 859 Amoretti
St Last known Court
& Collections Lander, WY
82520 Record

Telephone 2/24/21 859 Amoretti St Last known Court
Directory
82520 Record
Directory 2/
Last known Court Lander, WY 2/24/21 859 Amoretti St

Assistance Lander, WY 82520 Reverse 2/24/21 859 Amoretti St Last known Court Directory Lander, WY 82520 Record

Record Criminal 2/24/21 859 Amoretti St Last known Court Check/SIP Lander, WY 82520

County 2/24/21 859 Amoretti St Last known Court Corrections Lander, WY 82520

Department [probation/ parole records]
Tribe 2/24/21 859 Amoretti St
Last known Court

Lander, WY 82520 Other 2/24/21 859 Amoretti St

Last known Court
Parent Lander, WY 82520 Parent Record Relatives: 2/24/21 859 Amoretti St known Court [list relationship] Lander, WY 82520

Internet 2/24/21 859 Amoretti St Last known Court Lander, WY 82520

Search Lander, WY 82520
Record Other: 2/24/21 859 Amoretti St
Last known Court Lander, WY 82520

Record
6. Your affiant's efforts to locate the above-named parent have been unsuccessful and your affiant respectfully requests that service upon this parent be made by publication and that a copy be mailed to the

last known address. FURTHER YOUR AFFIANT SAYETH

NOT.

I declare under penalty of perjury that everything I have stated in this document is true and correct. Minn. Stat. § 358.116.

Jody Messner
For Carlton County Public Health and Human Service

Last known Court Record

ORDER

Based upon the foregoing Affidavit

Diligent Efforts, this Court hereby ordpublication on the above-referenced mat and that a copy be mailed to any last known

Dated: March 2, 2021

(Published in the Moose Lake Star-Gazette on March 11, 18, 25, 2021)

Office of the Minnesota Secretary of State Certificate of Assumed Name

Minnesota Statutes, Chapter 333

The filing of an assumed name does not provide a user with exclusive rights to that name. The filing is required for consumer protection in order to enable customers to be able to identify the true owner of a business

ASSUMED NAME: Moose Lake Village Assisted Living-Oakview
PRINCIPAL PLACE OF

BUSINESS: 7171 Ohms Lane Edina MN 55439 United States NAMEHOLDER(S): Name Augustana Oakview Care, LLC Address: 7171 Ohms Lane Edina Minnesota 55439 USA

If you submit an attachment, it will be incorporated into this document. If the attachment conflicts. with the information specifically set forth in this document, this document supersedes that data referenced in the attachment.

By typing my name, I, the undersigned, certify that I am singing this document as the person whose signature is required, or as agent of the pe son(s) whose signature would be required who has authorized me to sign this document on his/her behalf, or in both capacities. I further certify that I have completed all required fields, and that the information in this document is true and correct and in compliance with the applicable chapter of Minnesota Statutes. I under that by signing this document I am subject to the penalties of periury as set forth in Section 609.48 as if I had signed this document under oath.

SIGNED BY: Briana Eddleston

Mailing Address: None Pro-

EMAIL FOR OFFICIAL NO-TICES: briana.eddleston@ cassialife.org

Work Item 1221752400027 Original File Number 122175200027 STATE OF MINNESOTA

OFFICE OF THE SECRE-TARY OF STATE FILED 03/03/2021 11:59 PM

/s/ Steve Simon Secretary of State (Published in the Moose Lake Star-Gazette on March 11, 18, 2021)

Office of the Minnesota Secretary of State Certificate of Assumed Name

Minnesota Statutes, Chapter

The filing of an assumed name does not provide a user with exclusive rights to that name. The filing is required for consumer protection in order to enable customers to be able to identify the true owner of a business.

ASSUMED NAME: Moose Lake Village Assisted Living-Kenwood

PRINCIPAL PLACE OF BUSINESS: 7171 Ohms Lane Edina MN 55439 United States NAMEHOLDER(S): Name ugustana Mercy Care Center

Address: 7171 Ohms Lane Edina Minnesota 55439 USA

If you submit an attachment, it will be incorporated into this document. If the attachment conflicts with the information specifically set forth in this document, this document supersedes that data referenced in the attachment.

By typing my name, I, the undersigned, certify that I am singing this document as the person whose signature is required, or as agent of the person(s) whose signature would be required who has authorized me to sign this document on his/her behalf, or in both capacities. I further certify that I have completed all required fields, and that the information in this document is true and correct and in compliance with the applicable chapter of Minnesota Statutes, I under that by signing this document I am subject to the penalties of perjury as set forth in Section 609.48 as if I had signed this

document under oath.
SIGNED BY: Briana Eddleston

Mailing Address: None Pro-

EMAIL FOR OFFICIAL NO-TICES: briana.eddleston@ cassialife.org
Work Item 1221750900025

Original File Number 1221750900025

STATE OF MINNESOTA OFFICE OF THE SECRE-TARY OF STATE FILED 03/03/2021 11:59 PM /s/ Steve Simon

(Published in the Moose Lake Star-Gazette on March 11, 18, 2021)

Po A

Secretary of State

Visit the Moose Lake Star-Gazette website. www.mlstargazette.com

Trying to reach the Star Gazette?

Phone: (218) 485-4406 Email: evergreen@mlstargazette.com

Put on your TV·Ears®

TV•Ears Original[™] \$129.95 Headset weighs only 2 oz NEW SPECIAL OFFER (((WIRELESS)) NOW \$5995

TV·EARS

Call 1-833-406-1748

Cloquet, MN 55720 417 3rd Street, Cloquet, MN 55720 417 3rd Street, Cloquet, MN 55720 417 3rd Street, 3/2/21 3/2/21 et. MN 55720 Affidavit of Diligent Efforts to Locate Criminal Check 3/2/21 /SIP 417 3rd Street, Cloquet, MN 55720 County 3/2/21
Corrections Department probation/parole record Tribe 3/2/21 County 417 3rd Street, Cloquet, MN 55720

In the Matter of the Welfare of the Child(ren) of: In the Matter of the Children of: Dawn Marie Saarela and Barry Steven Martin

COUNTY OF Carlton

CCPHHS Child Protection, states the following:

1. Your affiant is employed by Catton County Social Services and has attempted to tet the parent in the above-captioned matter.

2. The name and birthdate of the parent who is the subject of this affidavit is as follows:
Barry Steven Martin 3/1/1978

3. The last known address on record for this parent, for purposes of meeting the

nts for publication, is as follows

Cioquet, MN 55702
4. Through the following process, you affiant has confirmed that this address is not the current address for this parent:

- Attempts to contact parent by phone and mail at this address have failed.

5. Diligent efforts have been made by your affiant, or staft under your affiant's direction, to locate this parent by checking the following resources:

Resource Date Checked Last Address on Record Explanation of Last Address on Record

3SIS/CSIS 3/2/21 417 3rd Street,

Cloquet, MN 55720

1ecocds) 3/2/21 Last known Court Record [Economics Assistance Records, GA, MFIP] County Parental 3/2/21 Fee Unit

417 3rd Street, Last known Court Record Cloquet, MN 55720

(Published in the Moose Lake Star-Gazette on March 18, 25, April 1 2021)

0154 EMPLOYMENT

MARCH 18, 2021

Moose Lake Communit Moose Lake Community School is seeking a Full-Time Special Educa-tion Paraprofessional that will work 1:1 with students with physical or other disabilities. or other disabilities.
This position could also include helping with personal functions such as feeding and toileting. Required to be able to lift at least 50 pounds. PCA Certification (or PCA Certification (or ability to obtain). Posi-sition open until filled. Questions can be direct-ed to Kraig Konietzko, Elementary Principal, at 218-485-4435, ext 1116. Interested ap-plicants can download the job application from the Moose Lake School website and email to website and email to Kraig Konietzko (kraig. konietzko@isd97.org) 0154/12/chg

Moose Lake Community School is seeking a Part-time Cook. Posi-tion would start April 1st. Interested appli-cants can download the job application from our school website or email the district office for one (shari.anderson@isd97.org). Posi-tion open until filled. 0154/12/chg

Hiring 5 people to join our manufacturing team in Sturgeon Lake, MN. Starting \$10/hr., raise after training. Part & Full time positions available. Must have own transportation. Call 218-348-5627.

0154/9-13/chg

DC Garage Door is looking for Garage Door Installer/Technician. Construction experience preferred. (218) 380-2265.

DCgaragedoor at msn.com 0154/39/tfc/bill

Busy sales office in Barnum, MN is looking for an organized individual to join our team as our Administrative/Marketing Assistant.

Experience in Microsoft programs, phone reception and Customer Service is a must. Competitive wage Paid Time Off & Paid Holidays are part of this full-time position.

> Please email your resume to jenny@newidealhomes.com.



Full-Time Assistant Project Manager

for hire at busy home **IDEALHOMES**

builder in Barnum This administrative position will assist the Project Manager in all

aspects of home building projects. Strong computer and organizational skills a must. Competitive wage, Paid Time Off & Paid Holidays are part of this full-time position.

Please email your resume to jenny@newidealhomes.com.

FIREWOOD HEATING

Interested in Free Timber Appraisal? Have 20-Plus Acres of

mature timber's Call Joe Kelash at Carlson Timber (612) 390-0496 358/31/tfc

102 SERVICES

Sturgeon Lake, MN SEPTIC SYSTEMS Designed and Installe Basements Excavated City Sewer and Water Connections. Call Tory at 218-485-0900

JOHNSON UNDERGROUND

106.9 "The Moose" Moose Lake, MN

The area's hottest

Classic Hits

Radio Station

From Hinckley to Duluth, cruise to the

sounds of the 70's and 80's

*Now streaming online local talk shows and

Tune in to the Radio Auction every Wed. at 10:00 a.m.

**** Exclusive Home of ML/WR Rebel Sports

Broadcasting All of the Minnesota Twins Games

***Northland Magazine every Sat. at 7:00am

COUNTY AGENCY SOCIAL WORKER CHILD PROTECTION

Health & Human Services Children Services Unit

Essential Duties: Ability to comprehend complex screening criteria, assess situations based on the criteria. assimilate and process information which is not presented in a concurrent fashion, and to make recommendations for disposition of this information. Prepares various reports, summaries, findings, etc. on cases. Consults with psychia

trists, attorneys and others regarding cases Minimum Qualifications: A bachelor's degree from an accredited four-year college or university with a major in social work, psychology, sociology or closely related field or a bachelor's degree from an accredited four-year collegor university with a major in any field and one year of experience as a social worker in a public or private social services agency. Also, valid driver's license and appropriate certification and licensure

Salary: \$25.06/hr - \$31.49/hr DOO Closing Date: March 26, 2021 @ 4:30 pm For complete posting, visit our county website @



"MOVING FORWARD

TO BETTER SERVE YOU'

DRDSTROM'S

11 IN MEMORIAM

DENNIS ALVIN JOHNSON

There are only so many leap years You made it to

twenty-two.
Friends that you shared
your birthday with
And the cakes were

quite a few.

You shared a lot of

102/12/bill

Temporary Editorial Assistant Position

We will have a temporary full time editorial assistant position open in our Pine City office while a person is out on a leave of absence. This person will work with the Pine City Pioneer editor to produce and design the weekly newspaper. They will also format legal notices for 5 newspapers, obituaries and other news. Must be very detail oriented and good with computers.

Proficiency in InDesign and Photoshop is desired.

Please send resume to Jeff Andres, Group Publisher, 930 Cleveland St S, Cambridge, MN 55008 or email jeff@northstarmedia.net.

Excavating State Certified Sewer Sv · Cat & Backhoe Work

> (218) 485-4058 After 6:00 p.m. Contractor ID #5313

Sandberg

REGION AIR LIGHT
POWER & HEATING
License # EA 002332
•ELECTRICAL
• REFRIGERATION TRENCHING •ELECTRICAL WIRING COOLERS

• FREEZERS AND BULK TANKS • BOILERS FORCED AIR VENMAR • HRV

218-485-0551 218-380-3612 Cell

your wisdom and talents with friends and neighbors and us. I wish I could store it in microchips

Cuz on paper...it would fill a pretty big bus.

My heart is aching, the cut goes deep. But I know that your

Moose Lake, MN

POSITION OPEN **Energy Housing Department** Administrative Assistant

Excellent math, written and oral communication skills, knowledge of computers, ability to file electronically, type w/efficiency and accurateness, note-taking abilities, and organizational

skills. High School Diploma or equivalent required plus three years' experience. Starting Minimum Pay, DOQ: \$18.44- \$19.43.

No resumes accepted. Applications accepted until 4:00p.m. March 29th, 2021.

For more information, anapplication, or special accommodations, call Lakes & Pines (320) 679-1800, or visit our website at w.lakesandpines.org. Women, minorities individuals with disabilities and veterans are encouragedto apply. Lakes and Pines is an Equal Opportunity Employer.

pain is gone So...rest in peace Dad and just sleep.

H

Some have said in passing, sorry that you "Lost your Dad" But...I know exactly

where he is. For that I am really u: 0011/12/pd Star-Gazette website, Star-Gazette,

evergreen@mlstargazette com Call the Moose Lake Star-Gazette office. (218) 485-4406

RESIDENTIAL - COMMERCIAL Payar • Rubber & Hot Tar • Metal ROOFING

· Shingles · Flat Roofs

 Roof Leaks
 Roof Repairs **Now Doing Seamless Gutters**

Serving the Northland Since 1997

Free Estimates • Ask About Our Warranties
MN Lic. #RR219482 Moose Lake, MN (218) 485-8604 Toll Free 1-800-620-3714

BOGO 40% OFF Renewal by Andersen. The Better Way to a Better Window



CRIMSON CANYONS & MESAS NATIONAL PARKS TOUR

10 days, departs June - September 2021

edge of the Grand Canyon in this tour.

Las Vegas • Grand Canyon • Bryce Canyon • Zion • Capitol Reef • Arches & Canyonlands • and more —

Experience the red rocks of these 6 iconic national parks. Travel through deserts, forests, mountains, and to the very

VACT

promo code N7017 1-877-375-2291

mcan

Minnesota Classified Advertising Network

PROFESSIONAL SERVICES DIRECTORY

To advertise here, call the Star-Gazette at (218) 485-4406



218.485.4401 Moose Lake, MN

Store hours: M-F: 9 a.m.-6 p.m. Saturday: 9 a.m.-1 p.m. Drive-Thru Window!

cepts most prescription cards Accepts Medicare Local Delivery- Moose Lake Area Call for details & schedule

BARNUM AUTOMOTIVE

- Repair, New & Used **Auto Parts**
- •24 Hour Towing Auto Recycling
- 4144 County Rd 6 Barnum, MN (218) 389-3187

Read More About This Week's Edition At Our Website: mlstargazette.com

Quality Photo Reprints

Quality photo reprints available at (218)485-4406 or email evergreen@mlstargazette.com

Available at the Star-Gazette Office

 Star-Gazette Askov American Pine County Courier



ADVERTISE

Moose Lake Star-Gazette Phone: (218) 485-4406 Email: evergreen @mlstargazette.com

EMPLOYMENT PRAIRIE WOODS ELEMENTARY Education Special Education Teacher. New London-Spicer Schools. Required: MN special education teaching license in one or more disability categories issued by PELSB. ABS or Multiple Licensure areas preferred. For more info, visit: www.nls.k12.mn.us/employment

MIDDLE SCHOOL/HIGH SCHOOL amily and Consumer Science Teacher. New London-Spicer Schools. Required: Teaching License. For more info www.nls.k12.mn.us/employment

HIGH SCHOOL SPANISH TEACHER New London-Spicer Schools. Required: MN Teaching License. For more info, visit: www.nls.k12.mn.us/employment

KMS PUBLIC SCHOOLS

has FT elementary teaching posi-tion available August 2021. Apply online: www.kms.k12.mn.us; or send letter of interest, resume, transcripts, three letters of recommendation to: KMS, Box 168, Kerkhoven, MN 56252

Advertise here statewide in 230+ newspapers for only \$279 per week! Call 800-279-2979

WANTED TO BUY

ALL 1970S MOTORCYCLES

Running or not. Titled or not. Cash in exchange. Sell now while prices are high! Call Dan at 612/720-2142

WANTED 1970S MOTORCYCLES Running or not, no title okay! Get cash and make some room! Always pay-ing more! Call Mike at 320/420-7675

FARM EQUIPMENT OWN LAND IN MINNESOTA?

Our hunters will pay top \$\$\$ to lease your land. Call now for free info packet: 866/309-1507 Ref# MN11721 www.BaseCampLeasing.com

SEED/FEED/GRAINS

PROTECT YOUR YIELD from soybean white mold and SDS. Ask your seed dealer for Heads Up® Seed Treatment. Cost-effective. Proven results. HeadsUpST.com/plant21 or 866/368-9306

MISCELLANEOUS

TIMESHARE CANCELLATION EXPERTS

Over \$50,000,000 in timeshare debt & fees cancelled in 2019. Get free informational package & learn how to get rid of your timeshare! Free consultations. Over 450 positive reviews. Call 833/619-1117

MISCELLANEOUS

AT&T WIRELESS
Two great new offers! Ask how to get

the new iPhone 11 or Next Genera-tion Samsung Galaxy S10e on us with AT&T's Buy one, Give One offer. While supplies last! Call 855/332-0464

DONATE YOUR CAR
truck or boat to Heritage For The
Blind. Free 3-day vacation, tax
deductible, free towing, all paperwork taken care of 844/220-9501

4G LTE HOME INTERNET

Now available! Get GotW3 with lightning fast speeds, plus take your service with you when you travel! As low as \$109.99/mo! 844/960-4698

HEARING AIDS!!

Buy one/get one free! Nearly invisible, fully rechargeable In-Ear Nano hearing aids priced thousands less than competitors! 45-day trial! Call: 833/373-0926

DISH NETWORK \$64.99

DISH NETWORK \$64.99
for 190 Channels! Blazing fast internet, \$19.99/mo. (where available.)
Switch & get a FREE \$100 Visa gift
card. FREE voice remote. FREE
HD DVR. FREE streaming on ALL
devices. Call today! \$55/\$62-4309

12 MOOSE LAKE STAR GAZETTE COMMUNITY MARCH 18, 2021

www.MI StarGazette.com







ELLA HEATON | SUBMITTED

Rowdy Wranglers 4H share donations with community

Carlton County Rowdy Wranglers 4H club created tie blankets that were donated to Cloquet and Moose Lake Hospitals at their March 7 meeting. Donations of hay bags, horse treats, and cat food were also purchased by the club for the Seeds of Hope Foundation.



DAVID LARSON | SUBMITTED

Moose Lake Bantams advance to Regionals

Bantams at Moose Lake are advancing to Regionals in Stillwater on March 19 and 21. They are the number one seed for District 11 after a weekend tournament where they beat Duluth East (7-1), Proctor (8-1) and Duluth East Red (6-1). Goalie Eli Gilbertson allowed only three goals from over 50 shots on net in all three games.



JOANNE UNZEN | MOOSE LAKE COMMUNITY SCHOOL

Spring has sprung?

Mrs. Unzen's second grade class made Leprechaun traps after reading "Jamie O'Rourke and the giant potato" students used potatoes to bait their traps. With St. Patrick's Day on Wednesday, March 17 and the arrival of Spring on March 20 we hope the students had good luck catching a Leprechaun.







PHOTOS PROVIDED

Eagle gets a hand from Pine County deputy

On Saturday afternoon the Pine County Sheriff's Office was dispatched to an injured eagle on Highway 48 east of Hinckley, for an eagle that may have been hit by a car. The first photo is a still shot from the deputy's body camera as he picked up this majestic bird from the roadside. The second photo is the same eagle on the way to Osprey Wilds east of Sandstone. The sheriff's office was told that the eagle eventually was brought to the Raptor Center we are told. "Here's to a speedy recovery for our feathered friend," the Pine County Sheriff's Office posted on Facebook.

PUBLIC NOTICE: CARLTON COUNTY 2020 DELINQUENT TAX LIST										
				Names of Owners, Taxpayers & Interested Parties	Description of Property	Tax Year	Total Tax + Penalties			
	ICE OF DELINQUENT TAXES		District Court I		PLAT: 45 LOT: BLOCK:112 W 70 FT OF E 170 FT OF S1/2 THEREOF	I I	T i citatics			
TO: ALL PERSONS WITH LEGAL INTEREST IN THE DELINQUENT TAX LIST	PARCEL OF REAL PROPERTY DESCRIBED IN THE F		. 1	BALOW, TIMOTHY JON	06-045-7960 City of Cloquet CITY OF CLOQUET ORIGINAL PLAT PLAT: 45 LOT: BLOCK:127 N1/2 OF E 105 FT OF W 230 FT DOCKET 279043	I 2020 I	\$696.57 			
	inquent real property taxes and penalties are due has ilished to inform all persons that the listed property is s			MYLLYMAA, DAVID & SUSAN	06-045-7980 City of Cloquet CITY OF CLOQUET ORIGINAL PLAT PLAT: 45 LOT: BLOCK:127 \$1/2 OF E 105 FT OF W 230 FT DOCKET 310424	1 2020 I	\$1261.53 I			
The property owner, taxpayer, or other interested persons must either pay the tax and penalty plus interest and costs or file a written objection with the district court administrator. The objections must filed by April 7, 2021 stating the reason why the tax or penalty is not due on the property. If no objection is filed, a court judgment will be entered against the property for the unpaid tax, penalty, interest, and costs.			ROMANINI, NOAH J & MEREDITH E ONE ROOF COMMUNITY HOUSING	06-055-0520 City of Cloquet CITY OF CLOQUET CO AUD SUBD NO 1 PLAT: 55 LOT: 2 BLOCK:2	2020	\$2167.83				
For property under court judgment, the period of redemption begins on May 10, 2021 and ends three years later. The period of			I SPEARS, RYAN A & GEORGINA V	DOCKET 249516 & 271667 1 06-055-1040 City of Cloquet CITY OF CLOQUET CO AUD SUBD NO 1 PLAT: 55 LOT: 5 BLOCK: 3	1 2020 I	\$2542.50 I				
You may also enter into a confession of judgment forfeiture. This allows you to pay the delinquent ba enter into the confession. The length of the installing	as an alternative method to paying off the delinquen lance in equal annual installments, with the first insta nent plan varies: not eligible are commercial-industria ial/public utility property with a market value of \$500,1	Ilment due	at the time you lility property not	MULLEN, RYAN C	06-060-0600 City of Cloquet CITY OF CLOQUET CO AUD SUBD NO 2 PLAT: 60 LOT: 25 BLOCK	1 2020 I	\$747.00 I			
If you have homesteaded property, you may be eligil just 3% of their total household income and allow re	ble for a Senior Citizen's Property Tax Deferral, which of maining amounts to become a lien on the property that y.) It should be noted by property homesteaders that y monerty tax.	t may be o	deferred for later	FIRST NATIONAL ACCEPTANCE CO GAFFANEY, CRYSTAL & BRYAN C/D	06-070-0760 City of Cloquet CITY OF CLOQUET CO AUD SUBD NO 5 PLAT: 70 LOT: 36 BLOCK:	2020	\$279.27			
To determine how much interest and costs must be the address below.	added to pay the tax in full, contact the Carlton Count	y Auditor/1		I JOHNSON, KENT	I 06-085-0280 City of Cloquet I CITY OF CLOQUET CO AUD SUBD NO 25 I PLAT: 85 LOT: 11 BLOCK: 2	I 2020 I I I I	\$3411.00 I I I			
Carlton County Courthouse PO Box 130 Carlton, MN 55718 (218)384-9127 Fax (218) 384-9116	ī	6th	Amy Turnquist urt Administrator Judicial District Date: 2/12/2021	BIRNSTIHL, JUDY A	/ 06-090-0637 City of Cloquet CITY OF CLOQUET CO AUD SUBD NO 26 W 41 FT OF N 127.5 FT OF LOT 15 & E 34 FT OF N 127.5 FT OF LOT 16 DOCKET 243880	I 2020 I	\$1607.67 I			
	DELINQUENT TAX LIST		i	SPEARS, RYAN	06-095-0680 City of Cloquet	I 1 I 2020 I	\$1815.75			
Ine rollowing table contains a list of Real Property January 2, 2021. Interest calculated from January 1, be paid along with total tax and penalties in order for	located in Carlton County on which taxes and penal 2021 and county cost, which are not included in the a r a parcel of Real Property to be removed from the del	ties becan mount prir inquent ta:	ne delinquent on inted below, must clist.	KNOLL, JUSTIN M	CITY OF CLOQUET CO AUD SUBD NO 29 PLAT: 95 LOT: 33 BLOCK: SUBJ TO EASE	! ! ! !	1			
Individuals that own homesteaded property, and are month grace period during which no penalties will be delinquent tax list that have not applied may do so by	in the federal active military or other qualified duty set assessed for late payment of property taxes. Qualified providing a signed copy of their service orders or form ment was due. To file, determine eligibility, or for mon	vice, are e taxpayers DD214 tha	ligible for a four sappearing in the sappearing in the sat proves that the sappearing in the sappearin	I ZIMMERMAN, SCOTT A	O6-110-1380 City of Cloquet I CITY OF CLOQUET DIXONS ADDITION I PLAT: 110 LOT: 4 BLOCK: 5 DOCKET 284215	I 2020 I I 1 1 I I I	\$502.90 			
Names of Owners, Taxpayers & Interested Parties CLOQUET HOUSING	Description of Property 06-005-0370 City of Cloquet	Tax Year 2020	Total Tax + Penalties \$398.25	PAULSON, GREGORY W	06-110-2180 City of Cloquet CITY OF CLOQUET DIXONS ADDITION PLAT: 110 LOT: 2 BLOCK: 9 EX N 6 FT DOCKET 304856	2020 I	\$373.43 			
LIMITED PARTNERSHIP	ALLENS SUBD OF BLKS 63-74 & 89-98 PLAT: 5 LOT: BLOCK: 66 LOTS 5 THRU 8 INC			HINK, DENNIS	O6-110-2520 City of Cloquet CITY OF CLOQUET DIXONS ADDITION	1 2020 I	\$549.01			
WIEGERT, JOANNA M	06-005-0480 City of Cloquet ALLENS SUBD OF BLKS 63-74 & 89-98	2020		16TH ST LAND TRUST	PLAT: 110 LOT: BLOCK: 10 N 33 FT LT 7 AND S 15 FT LT 8	! ! ! !				
COPPAGE, MALCOLM B	ALLENS SUBD UP BLKS 63-74 & 89-98 PLAT: 5 LOT: 1 BLOCK: 68 S 12.5 FT OF LOT 1 06-005-0800 City of Cloquet ALLENS SUBD OF BLKS 63-74 & 89-98	2020		JEANS, NIAN A & GEONGINA V	06-145-0660 City of Cloquet CITY OF CLOQUET HIGHLAND PARK PLAT: 145 LOT: 20 BLOCK: 2 DOCKET 264595	1 2020 I	\$2628.00 			
 	PLAT: 5 LOT: 8 BLOCK: 69			DEVRIENDT, VICTORIA A CAMPBELL, STEVEN D	06-145-1100 City of Cloquet CITY OF CLOQUET HIGHLAND PARK PLAT: 145 LOT: 16 BLOCK: 3	2020	\$1101.03			
LEMKE, GLORIA BERTHIAUME, NAOMI C/D	06-005-1360 City of Cloquet ALLENS SUBD 05 BLKS 63-74 & 89-98 PLAT: 5 LOT: BLOCK: 94 LOT 4 AND E 10 1/2 FT LOT 7 DOCKET 270467 & 278383	2020	\$959.14 I	I NIEMIEC, PRECILLA	/ 06-153-0020 City of Cloquet SECT:24 TWP: 49.0 RGE: 17 ACRES: .00 HOLGATE ADDITION	I I I 2020 I	\$1986.99 I			
CLOQUET HOUSING LIMITED PARTNERSHIP	06-005-1740 City of Cloquet ALLENS SUBD OF BLKS 63-74 & 89-98 PLAT: S LOT: BLOCK: 96 LOTS 1 THRU 5 SUBJ TO EASE DOCKET 223509 & 284678 EX W 12 FT OF S 38 FT OF LOT 5	2020	\$2826.00 I	I I SMITH, AUDREY D	PLAT: 153 LOT:1 BLOCK:1 O6-160-0240 City of Cloquet CITY OF CLOQUET HUSEBYS ADDITION	I I I 2020 I	\$1897.75			
I CLOQUET HOUSING I LIMITED PARTNERSHIP I	06-005-1820 City of Cloquet ALLENS SUBD OF BLKS 63-74 & 89-98	2020	\$69.75 	1	PLAT: 160 LOT: 1 BLOCK: 2 N 50 FT OF S 95 FT	 	I			
FISHER, CAROLYN L	PLAT: 5 LOT: 9 BLOCK: 96 / 06-030-0340 City of Cloquet CITY OF CLOQUET CASE MELVILLE ADD	2020	\$1499.47	BOLIN, WALTER E & MAE A WAPPES, JOANNE MARIE	06-160-1320 City of Cloquet CITY OF CLOQUET HUSEBYS ADDITION PLAT: 160 LOT: BLOCK: 5 N 200 FT OF W 7 FT LOT 8 AND N 200 FT OF E 61 FT LOT 9 DOCKET 294889	2020 I	\$544.69 			
HOUSE, NATHAN D	PLAT: 30 LOT: 3 BLOCK: 2 \ 06-030-0800 City of Cloquet CITY OF CLOQUET CASE MELVILLE ADD	2020	\$1054.62	CONNER, DEBORAH	06-165-0400 City of Cloquet CITY OF CLOQUET INDUSTRIAL ADDITION PLAT: 165 L0T: 6 BLOCK: 1 S 1/2 EX S 150 FT	2020 I	\$100.58			
HAMMER, ANNE M	PLAT: 30 LOT: 5 BLOCK: 4 /		İ	MATTESON, JAMES	06-165-0660 City of Cloquet CITY OF CLOQUET INDUSTRIAL ADDITION	2020 I	\$20.03			
VANDERVORT, MARK H	06-033-0680 City of Cloquet CASE MELVILLE/REARRANGMNT BLK 1 & 3 PLAT: 33 LOT: BLOCK: 3 LOT 10 EX W 54 FT THEREOF AND E 54 FT 0F LOT 8	2020	i	MOOSE, ANTHONY A	PLAT: 165 LOT: 10 BLOCK: 1 E 1/2 OF S 1/2 EX S 125 FT 06-165-1240 City of Cloquet CITY OF CLOQUET INDUSTRIAL ADDITION	2020	\$1400.00			
LARSON, ALEXIS J	06-045-0920 City of Cloquet CITY OF CLOQUET ORIGINAL PLAT PLAT: 45 LOT: 8 BLOCK: C	2020		1	PLAT: 165 LOT: 8 BLOCK: 2 N 175 FT OF W1/2		' !			
WOLTER, ISAAC	06-045-3240 City of Cloquet CITY OF CLOQUET ORIGINAL PLAT PLAT: 45 LOT: 1 BLOCK: 19	2020	\$2819.25 \$2819.25	!	O6-200-0120 City of Cloquet CITY OF CLOQUET LAKEWOOD ADDITION PLAT: 200 LOT: 5 BLOCK: A	1 2020 I	\$665.54 			
	COM AT PT OF INTER OF AVE B AND ARCH ST THE ON S LINE OF AVE B TO ME COR OF LOT 1 TH S 49.5 FT TH W 100 FT TH N 49.5 FT TO BEG DOCKET 277045			MATTSON, JARED L	06-230-2680 City of Cloquet SECT:23 TWP: 49.0 RGE:17 ACRES: .24 CITY OF CLOQUET UNPLATTED PT NE1/4 NW1/4 SE1/4 COM NE COR TH W 244 FT TH S 140 FT FOR BEG TH W 151.6 FT TH S 123.9 FT TH E 151.4 FT TH N 123.9 FT TO BEG EX E 25	2020 	\$219.17 			
MARTI, JASON P	06-045-4640 City of Cloquet CITY OF CLOQUET ORIGINAL PLAT PLAT: 45 LOT: 8 BLOCK: 39	2020		ERICKSON, DAVID M & JULIE B	FT & EX N 10.0 FT THEREOF 06-245-0020 City of Cloquet LYNDS SUBD OF OUTLOT 37	1 1 1 2020 1	\$1205.89			
JOHNSON, LYN E & RAE L	06-045-4760 City of Cloquet CITY OF CLOQUET ORIGINAL PLAT PLAT: 45 LOT: BLOCK: 40 N 1/2 OF LOT 1	2020		WOOLLETT, STEVE & KATHLEEN	PLAT: 245 LOT: 1 BLOCK: 1 / 06-255-0240 City of Cloquet CITY OF CLOQUET MITCHELLS ADDITION	1 1 1 2020 1	\$204.00			
JOHNSON, LYN E & RAE L	06-045-4780 City of Cloquet CITY OF CLOQUET ORIGINAL PLAT PLAT: 45 LOT: 1 BLOCK: 40 S 1/2 EX N 53 FT DOCKET T12000 12003 12616	2020	i	I I I JACKSON, TERRI RAE	PLAT: 255 LOT: 6 BLOCK: 3 // O6-260-0260 City of Cloquet MITCHELLS ADDITION REARR OF BLKS 1 & 4	I I I I I 2020 I	 			
JOHNSON, LYN E & RAE L	06-045-4800 City of Cloquet CITY OF CLOQUET ORIGINAL PLAT PLAT: 45 LOT: 1 BLOCK: 40 N 53 FT OF S1/2	2020	\$265.50 I	MCLAIN, MARSHA J	PLAT: 260 LOT: 2 BLOCK: 4 SUBJ TO EASE DOCKET 303586 06-260-0400 City of Cloquet MITCHELLS ADDITION REARR OF BLKS 1 & 4	2020	\$88.45			
JOHNSON, LYN E & RAE L	DOCKET 250447 250450 256258 06-045-4840 City of Cloquet CITY OF CLOQUET ORIGINAL PLAT PLAT: 45 LOT: 2 BLOCK: 40	2020	\$576.00 I	I I I LEHTO, ROBIN L	PLAT: 260 LOT: 8 BLOCK: 4 DOCKET 273615 & 303926 06-260-0460 City of Cloquet MICHELLS ADDITION REARR OF BLKS 1 & 4	I I I I I 2020 I	\$793.94			
JOHNSON, LYN E & RAE L	E1/2 DOCKET 250447 250450 256258 06-045-5140 City of Cloquet CITY OF CLOQUET ORIGINAL PLAT PLAT: 45 LOT: 12 BLOCK: 40	2020	\$1026.00	I I MYLLYMAA, DAVID E JR & SUSAN L	PLAT: 260 LOT: 11 BLOCK: 4 O6-265-0160 City of Cloquet CITY OF CLOQUET MULLENS ADDITION	I I I 2020 I	\$482.57 I			
	ALL PTLYE OF LW BEG 106 FT W OF INTERS WITH W LN OF SIDWLK W SIDE BROADWAY/PROJ LINE OF N LINE OF SIDWLK N OF AVE D TH CONT NW TO N BOUNDARY LINE SUBJ TO EASE			MATA, FELIPE A	PLAT: 265 LOT: 8 BLOCK: DOCKET 270497 06-275-1460 City of Cloquet NELSONS SUBD OF OUTLOTS 35, 36 & 40	1 1 1 2020 1	\$7886.25			
JOHNSON, LYN E & RAE L	06-045-5160 City of Cloquet CITY OF CLOQUET ORIGINAL PLAT	2020	i	VILLAREAL, CARLOS G	PLAT: 275 LOT: 15 BLOCK: 5	 	 			
CLARK, SCOTT M & DIANE L	PLAT: 45 LOT: 13 BLOCK: 40 / 06-045-7240 City of Cloquet CITY OF CLOQUET ORIGINAL PLAT	2020		SANVIG, HEATHER	06-290-0280 City of Cloquet NORTHERN LUMBER CO EAST DIVISION PLAT: 290 LOT: 13 BLOCK: 7 DOCKET 269827	2020 I	\$2864.40			

ames of Owners, Taxpayers Interested Parties SANVIG, KRISTINE	Description of Property	Tax Year	Total Tax + Penalties	Names of Owners, Taxpayers & Interested Parties	Description of Property OTR SEC LN 208.5 FT N OF SE COR OF SD 40 TH	Tax Year	Total Tax + Penalties
SIERCKS, CHARLES	06-300-0430 City of Cloquet NORTHERN LUMBER CO WEST REARR	2020	\$45.00		UTH SEC EN 208.5 FT NO F SE COR OF SD 40 TH N 208.5 FT TH AT RT ANG W 208.5 FT TH AT RT I ANG S 208.5 FT TH AT RT ANG E 208.5 FT TO PT OF BEG		! !
	PLAT: 300 LOT: 2 BLOCK: 4 DOCKET 257368 & ALL OF ADJOINING VACATED HILL ST		i	I I Follett, daniel K & Denise A	06-510-2950 City of Cloquet	1 1 2020	\$125.43
WIITA, JENNIFER	I 06-300-1180 City of Cloquet I NORTHERN LUMBER CO WEST REARR I PLAT: 300 LOT: BLOCK: 8 I W 1/2 LOTS 8 AND 9	2020 I	i #500.00	11 11 11	SECT-15 TWP: 49.0 RGE-17 ACRES: 8.75 CITY OF CLOQUET PT OF NE1/4 OF NW1/4 COM AT SE COR OF NE1/4 OF NW1/4 TH W 905 FT TH 208.5 FT TH W 417 FT TH N 208.5 FT TH E 903 FT TH 2 208.5 FT	 	
O C HOLDINGS LLC	06-315-0683 City of Cloquet SECT:14 TWP: 49.0 RGE:17 ACRES: .00 CITY OF CLOQUET OUTLOTS PT OTLET IN GOVT LOT 7 COMM AT PT IN A NLY	2020	\$300.81 I	FOLLETT, DUSTIN K & ALYSSA M	TH E 417 FT TH S 208.5 FT TO BEG 1 06-510-2970 City of Cloquet SECT: 15 TWP 49.0 RGE:17 ACRES: 20.00 CITY OF CLOQUET	I I I 2020 I	 \$671.55
	I PROJOF W LN OF 8TH ST WHERE SAME IS INTERS BY A LN DRAWN PARL WITH & 1015T 195 FT NLY MEAS AT RGT ANG FROM CNTRLN OF ORG MAIN TRK OF RR TH E PARL WITH CNTRLN 124 FT TO PT OF BEG TH CONTE 120 FT TH S 120 FT TH W 120 FT TH N 120 FT TO PT OF BEG		 	I I FOLLETT, DUSTIN K & ALYSSA M I	NW1/4 NW1/4 EX N 660 FT 1 06-510-3010 City of Cloquet SECT-15 TWP: 49.0 RGE-17 ACRES: 6.00 CITY OF CLOQUET BEG SW COR OF SE1/4 OF NW1/4 TH E 40 RODS TH	I I I 2020 I	
IOHNSON, RAFFAELLO C	I 06-335-0140 City of Cloquet I CITY OF CLOQUET SAHLMANS SUBDIV PLAT: 335 LOT: 8 BLOCK: 1 LOT 7 AND E 10 FT OF LOT 8	2020	\$735.09	I I FOLLETT, DANIEL K & DENISE A	N 24 RODS TH W 40 RODS TH S 24 RODS TO BEG SUBJ TO EASE FOR INGRESS & EGRESS 06-510-3050 City of Cloquet SECT:15 TWP: 49.0 RGE:17 ACRES: 10.00	1 1 2020	\$99.90
SETTERQUIST, JOLENE E	06-345-0200 City of Cloquet 06-345-0200 City of Cloquet CITY OF CLOQUET SHAPUT ADDITION PLAT: 345 LOT: BLOCK: A ALL LOT 14 AND W 12.5 FT & N 10 FT OF LOT 19 DOCKET 256626	2020	\$323.14 	11 11 11 11	CITY OF CLOQUET PT OF SEI/40 FN WI/4 DESC AS BEG AT NE COR TH S 660 FT TH W 660 FT TH N 660 FT TH E 660 FT TO BEG	I I I I	
IIMMERMAN, DANIEL & TONYA	06-365-1200 City of Cloquet CITY OF CLOQUET 1955 SUMMYSIDE ADDITION PLAT: 365 LOT: 9 BLOCK: 8 THAIP FFOR LOTI TO LYE OF ELN OF LOT 5 EXT S TOS LN OF LOT 10 AND ALL OF LOT 9 EX TH PT LYING WO FE LN OF LOT 5 EXT SALT & ALSO	2020 I	\$116.63	FOLLETT, DUSTIN K & ALYSSA M TRETTEL, MICHAEL J & CAROL A	06-510-3070 City of Gloquet 15CT-15 Why-49 0 R6E:17 ACRES:12:00 CITY OF CLOQUET 1TH N 12 ACRES OF WH/2 SE1/4 NW1/4 1TH N 12 ACRES OF WH/2 SE1/4 NW1/4 06-510-3109 City of Cloquet SECT-15 TWP-49 0 R6E:17 ACRES: .69 CITY OF CLOQUET CLOQUET CITY OF CLOQUET CLOQUET CLOQUET CITY OF CLOQUET CLO	2020 1 1 1 1 2020	\$1239.06 1 1 1 1 1 1 1 1 1 1 1 1 1 1 1 1 1 1
(OIVISTO, BRIANNA	TH PT OF ADJ VAC PEARL ST O6-375-0440 City of Cloquet	I I 2020	i		PT N1/2 OF SW1/4 OF SW1/4 BEG AT SW COR OF N1/2 TH N 100 FT TH E 208 FT TH S 101.79 FT M/L TO S LN OF N1/2 TH W 208 FT TO BEG & S 8	! !	! ! !
/NUK, JAMES	CITY OF CLOOUET VIBERTS ADDITION PLAT: 375 LOT: 3 BLOCK: 1 COM AT NW COR LT3 BLK 1 THE 170FT TH S 110 FT TO BEG TH S 53.5 FT E 130 FT N 53.5 FT TH W 130 FT TO BEG	 	 	DAVIS, HENRY H & MARY E	FT OF N1/2 OF SW1/4 SW1/4 EX E 32.5 FT THEREOF 06-510-4180 City of Cloquet SECT:20 TWP: 49.0 RGE:17 ACRES:15.00	I I I 2020	1 1 \$2298.03
KIMINSKI DEVELOPMENTS LLC	06-395-0010 City of Cloquet	2020	\$191.25	T.	SEULZU IWP: 430 ROEL! 7 AURES, 13,00 CITY OF CLOQUET W1/2 SW1/4 NW1/4 EX W1/2 OF SW1/4 OF SW1/4 OF OF NW1/4 DOCKET 202259 06-510-4740 City of Cloquet	I I I 2020	
KIMINSKI DEVELOPMENTS LLC	06-395-0020 City of Cloquet 1971 REARR OF A J WHITES ADDITION PLAT: 395 LOT: 2 BLOCK: 1 DOCKET 285456	2020	\$191.25		SECT:21 TWP: 49.0 RGE:17 ACRES: .76 CITY OF CLOQUET PT OF SE1/4 SE1/4 COM AT SE COR OF SEC 21 TH N 963.5 FT TH W 330 FT TO A PT TH N 100 FT THE 330 FT TH S ALG SEC LINE 100 FT TO	2020 	\$301.27
KIMINSKI DEVELOPMENTS LLC	06-395-0030 City of Cloquet 1971 REARR OF A J WHITES ADDITION PLAT: 395 LOT: 3 BLOCK: 1 DOCKET 285456	2020	\$191.25	TRULSON, JOHN	PT OF BEG DOCKET 183368 & 251421 06-510-4980 City of Cloquet SECT-22 TWP: 49.0 RGE:17 ACRES: 2.89 CITY OF CLOQUET	2020	\$1763.20
KIMINSKI DEVELOPMENTS LLC	1 06-395-0040 City of Cloquet 1 1971 REARR OF A J WHITES ADDITION P LAT: 395 LOT: 4 BLOCK: 1 DOCKET 285456	1 2020 1	\$191.25 	1 1 1 1	PART OF 51/2 OF LOT 4 COM AT SW COR OF SEC 22 1 TH 538.2 FT TH N 1310.7 FT TH W 533.65 FT 1 TH S 1327.8 FT TO BEG EX S 914 FT THEREOF & 1 EX N 166 FT THEREOF & EX BEG AT NW COR OF S 1914 FT OF 51/2 OF 6007 LT 4 TH ERLY 148 FT TH	 	
XIMINSKI DEVELOPMENTS LLC	06-395-0050 City of Cloquet	2020	\$191.25	MASON, DUSTIN & KATE	NRLY 16 FT TH WRLY 148 FT TH SRLY 16 FT TO PT OF BEG 1 06-510-5692 City of Cloquet SECT.25 TWP: 49.0 RGE:17 ACRES: 1.59	I I I ₂₀₂₀	I I \$4253.25
KIMINSKI DEVELOPMENTS LLC	06-395-0060 City of Cloquet 1971 REARR OF A J WHITES ADDITION PLAT: 395 LOT: 6 BLOCK: 1 DOCKET 285456	2020	\$191.25 \$191.25		CITY OF CLOQUET COMM AT THE NW COR OF SW1/4 OF NW1/4 THE ON N LN OF SD SW1/4 OF NW1/4 1073.1 FT TO THE PLACE OF BEG TH CONT E ON THE N LN 232.17 FT ML TO THE E LN TH S ON SD E LN A DIST OF	 	
KIMINSKI DEVELOPMENTS LLC	1 06-395-0160 City of Cloquet 1 1971 REARR OF A J WHITES ADDITION PLAT: 395 LOT: BLOCK: 3 DOCKET 285456	1 2020 1 1	\$227.25 I	1 1 1 1 1	297.84 FT TH W TO A PT WHICH IS DIRECTLY 301.90 FT S OF THE TO PE BET HIN TO PT OF BEG EX A TRACT 25 FT ON THE N SIDE AND 30 FT ON THE E SIDE FOR STREET	 	
KIMINSKI DEVELOPMENTS LLC	06-395-0210 City of Cloquet 1971 REARR OF A J WHITES ADDITION PLAT: 395 LOT: 6 BLOCK: 3 DOCKET 285456	2020	\$227.25 	KIMINSKI PAVING, INC	06-510-5693 City of Cloquet SECT_25 TWP- 49.0 RGE-17 ACRES: 6.00 CITY OF CLOQUET PT OF SW1/4 DF NW1/4 BEG 1028.14 FT E OF AND 25 FT.S OF NW COR OF 40 TH SE TO PT. 49 FT. S	1 2020 I I	1 \$1557.00 I I
MUSUNURU, VAMSI	06-510-0900 City of Cloquet SECT: 5 TWP: 49.0 RGE:17 ACRES: 40.00 CITY OF CLOQUET SW1/4 OF NW1/4	2020 1	ı i		OF NE LINE AND 1043.14 FT E OF W LINE OF 40 TH S TO S LINE THE 282.17 FT TH N TO PT 25 FT S OF N LINE TH W 277.17 FT M.L TO BEG EX COM AT NW COR OF SD 40 TH E ON N LINE 1073.1 FT TO PT OF BEG TH CONT E ON N LINE 232.17 FT ML TO E LINE TH S ON E LINE 297.34 FT TO W	 	
ROTH, BRIAN O & MARGARET A	1 06-510-1575 City of Cloquet 1 SECT: 9 TWP: 49.0 RGE:17 ACRES: 10.00 1 CITY OF CLOQUET 1 N1/2 OF S1/2 OF NW1/4 OF NW1/4	2020 1 1	φ1/7.02 	IIIIIIIIIIIIIIIIIIIIIIIIIIIIIIIIIIIIII	TO PT 301.90 FT DIRECTLY S OF PT OF BEG TH N TO PT OF BEG & EX RD EASE 06-510-8372 City of Cloquet	I I I 2020	I I I \$69.44
COOLEY, DOROTHY	06-510-1640 City of Cloquet SECT: 9 TWP: 49.9 RGE-17 ACRES: 2.00 CTTY OF CLOQUET TH PT OF E 204 FT OF N1/2 OF N3/4 OF NE1/4 OF SE1/4 LYING N OF S 66 FT THEREOF	2020 2020	\$1186.99 		SECT:36 TWP: 49.0 REE-17 ACRES: 26 CITY OF CLOQUET COM SW COR OF 517.0 F SW1/4 OF NW1/4 THE 115.0 FT TH N 25 FT TO PT OF BEG TH N 401.63 FT ML. TO ROLAND RD TH E-50 FT TH S-401.63 FT ML. TO LAWRENCE RD TH W 50 FT TO BEG EX S-200 FT THEREOF DOCKET 202397 & 245825	 	
OULZER, ROBERT R JR	06-510-1950 Oily of Cloquet SECT-11 TWP-40 RGE-17 ACRES: 9.86 CITY OF CLOQUET N1/2 ST2 OF NW1/4 OF NEL14 SUBJ TO HWY 33 EASE & EX ALL TH PT OF FOLL PARCEL LY WITHIN N1/2 ST2 OF NW1/4 OF NEL14 DESC AS PT OF NW1/4 OF NEL14 COM AT NW CORT THS OT DEG 11 MIN 04 SEC W 567.70 FT TO PT OF DEG TH CONT TS OT DEG 11 MIN 04 SEC W 130 FT TH S 89 DEG 55 MIN 56 SEC E 300.49 FT TH H 03 DEG 10 MIN 04 SEC 150.07 FT TH H 03 DEG 55 MIN 56 SEC W 305.00 FT TO PT OF BEG SUBJ TO HWY 33 BASE EX PT SHOWN AS PARCEL 217 ON HM DOT FRW PLAT NO	2020	\$419.45	KIMINSKI PAVING, INC CLARK, GLORIA A	06-520-8433 City of Cloquet SECT:38 TWP- 49 0 RGE-17 ACRES: 6.20 CITY OF CLOOUSE PART OF NEI/40 FSW1/4 DESC AS BEG AT SW COR THEREOF TH N ALG W LINE OF SO NEI/40 FSW1/4 A DIST OF S630 OF IT H N8 90 DE 4 24 MIN 49 SEC E 456 64 FT TH S 4 DEC 28 MIN 48 SEC E 564 51 FT TO PT ON S LINE OF SD NEI/40 FSW1/4 DIST 16.50 FT W FROM W RAW LINE OF G N RR TH ALG S LINE OF SD NEI/40 FSW1/4 A DIST OF 49/78 2FT TO PT OF BEG TOGETHER WITH EASE FOR INGRESS & EGRESS	2020 2020 1	\$5553.00
ANDERSON, ALLEN L	09-13 10	1 1 2020 1	\$3049.17	CARLSON, SHARON ETAL MASON, COLLEEN KOSKI, MELANIE LANGLEY LANGLEY, WAYNE	06-650-0880 City of Cloquet I MIGLISH ADDITION I PLAT: 650 LOT: 3 BLOCK: 6 DOCKET 182822 & 268162 & 295988	1 2020 1 1 1	\$274.50
NHO BARNETT, SONYA J	R/W PLAT NO 09-11 AND PART OF N1/4 OF SW1/4 OF NE1/4 SHOWN AS PARCEL 211A ON MNDOT R/W PLAT 09-14 & EX N 45 FT OF SW1/4 OF NE1/4 06-510-2036 City of Cloquet	2020	I 	LANGLEY, DORIN		 	
PIERCE, NATASHA R	SECT:11 TWP: 49.0 RGE:17 ACRES: 8.63 CITY OF CLOOUET PART OF SE1/4 OF NE1/4 COMM AT SW COR OF SD SE1/4 OF NE1/4 TH N ON W LINE OF SD FORTY 386 FT TO PT OF BEG TH N ON SD W LINE OF SD FORTY	 	 	JOHNSON, JORDAN M & MARIE F	06-710-0380 City of Cloquet NOISEAUS SUBDIVISION PLAT: 710 LOT: 7 BLOCK: 2	1 ²⁰²⁰ 1 1	\$283.50
	TO A PT 208 FT S OF NW COR OF SD FORTY TH E PAR TO S LINE OF SD FORTY TO A PT 830 FT W OF E LINE OF SD FORTY TH S PAR TO E LINE OF SD FORTY TO A PT E OF PT OF BEG TH W PAR TO S LINE OF SD FORTY TO PT OF BEG DOCKET 274671	 	 	I MIDWEST PACIFIC INVESTMENTS, LLC	06-744-0040 City of Cloquet WAL-MART ADDITION PLAT: 744 LOT: 2 BLOCK: 1	1 2020 1 1	\$28163.25 I
MCLAIN, BEN R	SPLIT FROM PARCEL 2030 1 06-510-2610 City of Cloquet 1 SECT:12 TWP: 49.0 RGE:17 ACRES: 20.00 1 CITY OF CLOQUET 1 M1/2 NWILL NWILL ALONG 17/4973	2020	\$1801.10	MASON, DUSTIN K & KATE M	06-755-0260 City of Cloquet SECT:35 TWP: 48.0 RGE:17 ACRES: .00 VALLEY VIEW ESTATES 2ND ADDITION PLAT: 755 LOT:13 BLOCK:1	2020 	\$239.76 I
IOHNSON, LYN E & RAE L	N1/2 NW1/4 NW1/4 DOC 174973 1 06-510-2750 City of Cloquet SECT-12 TWP: 49.0 RGE:17 ACRES: 40.00 CT OF CLOQUET SW1/4 SE1/4	2020	\$2799.00	RUDEBECK, MICHAEL D	13-140-0161 City of Barnum SEOT: 1 TWP: 46.0 RGE:19 ACRES: .48 CITY OF BARNUM UNPLATTED ALL THAT PT OF GOV LOT 2 SEC 1 TWP 46 RG 19 LY N OF PUB RD RUNNING IN AN E & W DIR OVER &	2020 I	\$99.82 I
OCKLING, JACKSON R	06-510-2947 City of Cloquet SECT:15 TWP: 49.0 RGE:17 ACRES: 1.00 CITY OF CLOQUET TH PT OF NE1/4 OF NW1/4 DESC AS BEG AT PT ON	2020 1	\$265.50		ACROSS SD GOV LOT 2 WHICH LIES SE OF A LIN RUN PAR WITH AND DIST 207 FT SE OF LIN 'A' DESC BELOW & NE OF LIN 'B' DESC BELOW LINE 'A' BEG AT PT ON S LIN OF SD SEC 1 DIST 147.61 FT E OF SW COR TH R NE AT ANG 41 DEG 16 MIN 16 SEC	 	

Names of Owners, Taxpayers & Interested Parties	Description of Property	Tax Year	Total Tax + Penalties	Names of Owners, Taxpayers & Interested Parties	Description of Property	Tax Year	Total Tax + Penalties
	WITH SD 3.15 FT CURVE FOR 1300 FT TH ON TANGENT TO SD CURVE 620.1 FT TH TERM LINE 'B' BEG AT PT ON LN 'A' A DIST 300 FT SW ITS PT	 	i i	1 1 1	PLAT: 185 LOT: 9 BLOCK: 3 / /		
	OF TERM TH RUN SE AT RT ANGL TO SD LN A FOR 400 FT AND THERE TERM DOCKET 290725		!!	I JACOBSON, MARY	I 17-185-0340 City of Cromwell SECT:33 TWP: 49.0 RGE:20 ACRES: .00 RIVERVIEW MEADOWS	2020	\$281.25
LILLIBERG, GLEN A	13-150-0422 City of Barnum SECT:36 TWP: 47.0 RGE:19 ACRES: 1.66 CITY OF BARNUM UNPLATTED	2020	\$3/6.16 I	1	PLAT: 185 LOT: 10 BLOCK: 3		
	COM NW COR OF SW1/4 OF SE1/4 TH S 220 FT TO BEG TH S 110 TH E 660 FT TH N 110 FT TH W 660 FT TO BEG	 		WOOD CITY PROPERTIES LLC	17-300-0160 City of Cromwell CITY OF CROMWELL WRIGHTS ADDITION PLAT: 300 LOT: 8 BLOCK: 1	2020	\$524.25
HENDRICKSON, DONALD V & TERESA L	13-230-1620 City of Barnum ST PAUL AND DULUTH ADDITION PLAT: 230 LOT: 7 BLOCK: 10 S 50 FT	2020	\$183.32	WOOD CITY PROPERTIES LLC	17-300-0185 City of Cromwell CITY OF CROMWELL WRIGHTS ADDITION PLAT: 300 LOT: 9 BLOCK: 1 S1/2 OF E1/2 OF LOT 9 SUBJ TO EASE	2020	\$54.00
ANDERSON, TAYLOR DURET, TYLER	15-040-0240 City of Carlton CITY OF CARLTON BAUMANNS ADDITION PLAT: 40 LOT: 2 BLOCK: 2	2020		DSV SPV 2 LLC	1 19-010-0080 City of Kettle River I CITY OF KETTLE RIVER ORIGINAL PLAT PLAT: 10 LOT: 2 BLOCK: 1	2020	\$450.66
WENDLAND, CORY	E 10 FT 15-180-0329 City of Carlton	I I ₂₀₂₀	į l	KASDEN, KENNETH L	E 40 FT EX N 10 FT 19-010-1000 City of Kettle River	2020	\$69.75
	SECT: 7 TWP: 48.0 RGE:16 ACRES: .39 CITY OF CARLTON UNPLATTED PT OF SW1/4 DESC AS COM AT PT OF INTERS OF SRLY RW OF CO HWY 1 AND LN PAR WITH AND DIST 130 FT FROM E LN OF WEBBEKING SUBD SD			1	CITY OF KETTLE RIVER ORIGINAL PLAT PLAT: 10 LOT: 15 BLOCK: 3 /		
	DIST 130 FT FHOM E LN OF WEBBERING SUBU SU FT BEING 1999.87 FT N AND 1706.13 FT E OF SW COR OF SEC 7 TH S 05 DEG 40 MIN 20 SEC W 341.90 FT TO PT OF BEG TH S 15 DEG 25 MIN 10 SEC E 133.15 FT TH N 69 DEG 49 MIN 19 SEC E	 		KASDEN, KENNETH L	19-010-1020 City of Kettle River CITY OF KETTLE RIVER ORIGINAL PLAT PLAT: 10 LOT: 16 BLOCK: 3	2020 	\$69.75
WENDLAND, CORY	306.77 FT TH N 86 DEG 00 MIN 43 SEC W 324.13 FT TO PT OF BEG SUBJ TO STREET EASE	1 1 2020	I	KASDEN, KENNETH L	19-010-1040 City of Kettle River CITY OF KETTLE RIVER ORIGINAL PLAT PLAT: 10 LOT: 17 BLOCK: 3 /	2020	\$69.75
	SECT: 7 TWP: 48.0 RGE:16 ACRES: .60 CITY OF CARLTON UNPLATTED PT OF SW1/4 OF SEC 7 COM AT PT OF INTERS OF			HARRINGTON, ROBERTA A	19-010-1620 City of Kettle River CITY OF KETTLE RIVER ORIGINAL PLAT	2020	\$267.50
	SRLY R/W LN CO RD 1 AND LN DRAWN PAR AND 130 FT DIST FROM E LN OF WEBBEKING DIV SD PT BEING 1939.87 FT N AND 1706.13 FT E OF SW COR	 		MESSINA, KELLY JO	PLAT: 10 LOT: BLOCK: 5 LOTS 15 THRU 17		
	SEC 7 TH S 05 DEG 40 MIN 20 SEC W 341.90 FT TO PT 'A' TH S 15 DEG 25 MIN 10 SEC E 232.83 FT TO PT OF BEG TH N 15 DEG 25 MIN 10 SEC W			I BORGNINE, SHARON L	1 9-140-0039 City of Kettle River SECT: 9 TWP: 46.0 RGE:20 ACRES: .20 CITY OF KETTLE RIVER UNPLATTED	2020	\$52.08
	RETRACING PREV COURSE A DIST OF 99.68 FT TO PT 'B' TH N 69 DEG 49 MIN 19 SEC E 306.77 FT TO PT DIST 324.13 FT S 86 DEG 00 MIN 43 SEC E	! !		1	TH PT FORMER SOO LN RR RW IN NE1/4 DESC AS BEG AT PT OF INTER OF SRLY EXT OF W LN OF E 50 FT OF LT 3 BLK 7 OF PLAT OF FINLAND WITH		
	FROM PT 'A' TH S 08 DEG 02 MIN 11 SEC W 78.90 FT TH S 63 DEG 41 MIN 46 SEC W 279.33 FT TO PT 0F BEG SUBJ TO AND TOG WITH EASE		i i	1	NRLY R/W OF SD RR TH SRLY ALG SD SRLY EXT OF WLN OF E 50 FT LT 3 BLK 7 54.99 FT TH NWRLY PAR WITH SD RR R/W 115.49 FT TH NRLY 54.99	 	
NYQUIST, BARRY E	15-290-0140 City of Carlton CITY OF CARLTON SOUTH TERRACE DIV.	2020	\$1030.41 I	1 1 1	FT TO SD NRLY RR R/W TH SERLY ALONG RR R/W 115.49 TO PT OF BEG AND TH PT OF ADJ VAC ALLEY LY S OF LT 3 BLK 7		
	PLAT: 290 LOT: 4 BLOCK: 2 /		i i	I REINHOLD, KATHY	19-140-0125 City of Kettle River SECT: 9 TWP: 46.0 RGE:20 ACRES: .20	2020	\$206.51
NYQUIST, BARRY E	15-290-0770 City of Carlton CITY OF CARLTON SOUTH TERRACE DIV. PLAT: 290 LOT: 49 BLOCK: 2	2020 I		I GIVE ME SHELTER, LLC I	I CITY OF KETTLE RIVER UNPLATTED IN 50 FT OF FOLL DESC PT SW1/4 OF NE 1/4 COM AT PT OF INTERS OF S LN OF 2ND AVE & E BDRY LN		
KLINGA, MATTHEW	S1/2 15-290-1082 City of Carlton	2020	I \$130.50	1	OF MAIN ST TH S 250 FT TO PT OF BEG TH E 137.5 FT TH S 175.11 FT M/L TO S LN OF QTR TH W 177.5 FT M/L TO SW COR TH N 175.11 FT M/L		
	I CITY OF CARLTÓN SOUTH TERRACE DIV. I PLAT: 290 LOT: 13 BLOCK: 3 I PT LYING NERLY OF LN PAR TO AND 25 FT SWRLY			1 1 1	TO A PT W OF PT OF BEG TH E 40 FT M/L TO PT OF BEG		
BLOSSOM, JEROME C	OF COMMON LOT LN OF LOTS 12 & 13 BLOCK 3 15-350-2200 City of Carlton	2020	I \$674.10	I BERHOW, SHERRY L	1 9-140-1469 City of Kettle River SECT: 9 TWP: 46.0 RGE:20 ACRES: .87 CITY OF KETTLE RIVER UNPLATTED	2020	\$183.15
BLOSSOM, JAMES C	CITY OF CARLTÓN WOODLAND PARK PLAT: 350 LOT: 10 BLOCK: 7 & W1/2 ADJ VAC ALLEY			1	PT OF GOVT LOT 4 BEG ON N LINE OF LOT 4 567 FT W OF NE COR TH S 241.70 FT TH W 158 FT TH N 241.70 FT TH E 158 FT TO PT OF BEG		
SPEARS, RYAN A & GEORGINA V	15-510-1685 City of Carlton CITY OF THOMSON ORIGINAL PLAT PLAT: 510 LOT: BLOCK: 16	2020	\$215.34 	I MOOSE LAKE DEVELOPMENT LLC	1 21-010-5240 City of Moose Lake 1 CITY OF MOOSE LAKE ORIGINAL PLAT 1 PLAT: 10 LOT: 6 BLOCK: 34	2020	\$580.50
JUNG, KELLY M	LOTS 4-5 & 22-23 EX W 30 FT OF LOTS 5 & 22 15-510-2340 City of Carlton	2020	I \$494.76	I MOOSE LAKE DEVELOPMENT LLC	21-010-5270 City of Moose Lake	2020	\$483.75
	CITY OF THOMSON ORIGINAL PLAT PLAT: 510 LOT: BLOCK: 18 LOTS 44 THRU 46			1	I CITY OF MOOSE LAKE ORIGINAL PLAT PLAT: 10 LOT: BLOCK: 35 LOTS 1, 2 AND 3		
KETTNER, DIXIE	15-510-2440 City of Carlton CITY OF THOMSON ORIGINAL PLAT PLAT: 510 LOT: 6 BLOCK: 19 DOCKET 214184 & 305289	2020	i i	MILCZARK, GREGORY M & LINDA K RYAN, KATHLEEN M	21-010-7200 City of Moose Lake CITY OF MOOSE LAKE ORIGINAL PLAT PLAT: 10 LOT: BLOCK: 44 S1/2 OF LOT 9 AND 10	2020	\$807.24
KULASZEWICZ, JERRY	15-678-0640 City of Carlton SECT: 5 TWP: 48.0 RGE:16 ACRES: .16	2020	\$774.69 	I BRANSON, GREGORY L	21-010-8400 City of Moose Lake I CITY OF MOOSE LAKE ORIGINAL PLAT	2020	\$104.86
	CITY OF THOMSON UNPLATTED COM ON CENT LINE OF VERMILLION ST AT PT WHERE DIVIDING LINE BETWN LOTS 14 AND 15 BLK 2 THOMSON VIL IF PRODUCED W WOULD INTERS TH		1 1	BRANSON, GREGORY L	PLAT: 10 LOT: 1 BLOCK: 51		0400.50
	HOMISSIAN VILLER THROUGHER WOULD HINERS I H SAME THI N ALG SAID CENT LINE 50 FT TH W AT RT ANG TO SAID N AND S LINE 150 FT TH SE 65 FT THE 120 FT TO PL OF BEG BEING PART OF SE1/4 SW1/4 DOC 174698		i i	BRANSON, GREGORY L	21-010-8420 City of Moose Lake CITY OF MOOSE LAKE ORIGINAL PLAT PLAT: 10 LOT: 2 BLOCK: 51 DOCKET 256809	2020	\$100.58
BAKKEN, SCOTT C & MARY E	17-090-0340 City of Cromwell CITY OF CROMWELL GREEN HILL ADDITION	2020	\$1026.13	I BRANSON, GREGORY L	21-010-8430 City of Moose Lake CITY OF MOOSE LAKE ORIGINAL PLAT PLAT: 10 LOT: 3 BLOCK: 51	2020	\$100.58
	PLAT: 90 LOT: 10 BLOCK: 2	 		I I SKINNER, JAMES E	DOCKET 256809 21-090-0400 City of Moose Lake	2020	\$4.34
WENTZ, ALYSSA M BONNER, JUSTIN	17-170-0010 City of Cromwell SECT: 3 TWP: 48.0 RGE:20 ACRES: 50.71 CITY OF CROMWELL LANDS IN VIL	2020 I	1 \$1705.62 I	1	I CITY OF MOOSE LAKE EAST SIDE PARK I PLAT: 90 LOT: BLOCK: 3 I E 1 FT OF S 75 FT OF LT 13		·
	N1/2 OF NE1/4 EX COM AT SW COR OF N1/2 OF NE1/4 FOR PT OF BEG TH N 520 FT TH SE AT ANG OF 64 DEG 30 MIN TO PT 1154 FT E OF		i i	LEUNG 2000 TRUST, STEPHEN & HELEN	21-190-1195 City of Moose Lake SECT:28 TWP: 46.0 RGE:19 ACRES: 4.25	2020	\$24323.88
	PT OF BEG TH W 1035 FT TO PT OF BEG EX RY RW EX COMM AT PT OF INTER OF W L OF SD NW1/4 NE1/4 & NRLY R/W L OF HWY 210 AS PT			MOK, KENNETH K	CITY OF MOOSE LAKE UNPLATTED BEG AT INTERS OF W LN OF SW1/4 OF SW1/4 AND N LN OF S 120 FT OF SW1/4 OF SW1/4 TH ERLY		
	OF BEG TH E ALG N R/W L 700 FT TH N PAR TO W L TO S R/W L OF N P RY TH WRLY ALG R/W L 700 FT M/L TO W L TH S ALG W L TO PT OF BEG		ı i	1	I 460.02 FT TO E LN OF W 460 FT TH NRLY 328.24 I FT TO CNTRLN OF ST HWY 73 TH NWRLY 549.71 FT TO W LN OF SW1/4 OF SW1/4 TH SRLY 627.24 FT		
	SUBJ TO HWY 210 EASE & EX TH PT OF GOVT LTS 1 & 2 SHOWN AS PARCEL 260 A ON MNDOT R/W PLAT 09-08		i i	I I COLLETTE, DOROTHY	TO PT OF BEG TOG WITH EASES 21-285-0500 City of Moose Lake	2020	\$264.74
PFISTHNER, TRENT L & HALEY M	17-170-0032 City of Cromwell SECT: 3 TWP: 48.0 RGE:20 ACRES: 5.00	2020	\$985.47	1 1 1	SOUTHTOWN PLAT: 285 LOT: 8 BLOCK: 2 EX N 50 FT SUBJ TO EASE		
VINC DATTI	CITY OF CROMWELL LANDS IN VIL S 20 RDS OF W 40 RDS OF SW1/4 OF NE1/4 17-170-0070 City of Cromwell	I I I anan	ı	CROOKS, KATHLEEN	23-010-1200 City of Scanlon CITY OF SCANLON ORIGINAL PLAT	2020	\$3048.85
KING, PATTI KEDROWSKI, JOHN	SECT: 3 TWP: 48.0 RGE:20 ACRES: 2.00 CITY OF CROMWELL LANDS IN VIL COMM AT A PT ON SEC LN BTWN SEC 3 & 4 ON S	2020	I 9170.54 I I	I I URNESS, DAVID	PLAT: 10 LOT: BLOCK: 2 LOTS 28/29/30	2020	\$67.27
	SIDE OF RR RW TH E 1317 FT FOR PT OF BEG TH S 416.85 FT TH E 209 FT TH N 416.85 FT TH W 209 FT TO PT OF BEG SUBJ TO HWY 210 EASE		l 1	CARLTON COUNTY	23-040-0620 City of Scanlon CITY OF SCANLON BROOKS SCANLON ADDITION PLAT: 40 LOT: 17 BLOCK: 3	2020	907.27
WALTERS, MARILYN J	17-170-0460 City of Cromwell SECT: 4 TWP: 48.0 RGE:20 ACRES: .29	2020	S318.86	URNESS, DAVID	23-040-0640 City of Scanlon CITY OF SCANLON BROOKS SCANLON ADDITION	2020	\$99.82
	CITY OF CROMWELL LANDS IN VIL PT OF NE1/4 OF NW1/4 BEG 1317 FT S OF N1/4 POST OF SEC 4 TH W 33 FT TO BEG TH W 150 FT	! !		I CARLTON COUNTY	PLAT: 40 LOT: 18 BLOCK: 3		
	TH N 85 FT TH E 150 FT TH S 85 FT TO BEG EX HWY 73 R/W		ı i	URNESS, DAVID CARLTON COUNTY	23-040-0660 City of Scanlon CITY OF SCANLON BROOKS SCANLON ADDITION PLAT: 40 LOT: 19 BLOCK: 3	2020	\$99.82
JACOBSON, MARY	17-185-0280 City of Cromwell SECT:33 TWP: 49.0 RGE:20 ACRES: .00 RIVERVIEW MEADOWS	2020	J \$390.23	URNESS, DAVID	23-040-0680 City of Scanlon	2020	\$99.82
	PLAT: 185 LOT: 7 BLOCK: 3	 	 	CARLTON COUNTY	CITY OF SCANLON BROOKS SCANLON ADDITION PLAT: 40 LOT: 20 BLOCK: 3		
JACOBSON, MARY	17-185-0300 City of Cromwell SECT:33 TWP: 49.0 RGE:20 ACRES: .00 RIVERVIEW MEADOWS	2020	I \$5/8.25 I	JOHNSON, RODNEY & SHANNON	23-100-0700 City of Scanlon CITY OF SCANLON DUNLAPS FIRST ADDITION	2020	\$425.84
	PLAT: 185 LOT: 8 BLOCK: 3	 	 	RADOSEVICH, PETE & TARA	PLAT: 100 LOT: BLOCK: 2 LOT 4 AND N 10 FT OF LOT 3 & BEG AT SW COR OF LOT 5 TH E 120 FT TO SE COR OF LT 5 TH NRLY		
JACOBSON, MARY	17-185-0320 City of Cromwell SECT:33 TWP: 49.0 RGE:20 ACRES: .00 RIVERVIEW MEADOWS	2020 I		 	I ALG E LN 5 FT TH WRLY TO SW COR OF LT 5 & I THERE TERM		

FILE INIOCINEWS VIOUSE Lake Stal Gazette Cariton County 2020 Delinquent lax Lis									
Names of Owners, Taxpayers	Description of Property	Tax Year	Total Tax	Names of Owners, Taxpayers & Interested Parties	Description of Property	Tax	Total Tax + Penalties		
& Interested Parties SMITH, BARBARA R	23-210-0160 City of Scanlon CITY OF SCANLON KLISTERS ADDITION	2020	+ Penalties \$763.84	I BECK, DAVID	SECT:12 TWP: 47.0 RGE:21 ACRES: 40.00 TOWN OF AUTOMBA	Year	+ Penaities		
l I	PLAT: 210 LOT: 8 BLOCK: 1	1	i	I BECK, JANE	I NW1/4 NE1/4 DOCKET 312937		1 1		
SMITH, BARBARA R	23-210-0180 City of Scanlon CITY OF SCANLON KLISTERS ADDITION PLAT: 210 LOT: 9 BLOCK: 1	2020	1	MENDOZA, YOLANDA E	36-015-3110 Township of Automba SECT:20 TWP: 47.0 RGE:21 ACRES: 40.00 TOWN OF AUTOMBA SE1/4 OF NET/4 SUBJ. TO RD EASE	2020	\$1160.95		
MYLLYMAA, DAVID	23-270-0881 City of Scanlon SECT_24 TMP- 49.0 RGE-17 ACRES: .00 CITY OF SCANLON UNIVELATED BEG NW COR OF NW1/4 OF SE1/4 TH S 66 FT TO BEG TH COMTS 66 FT TH E 200 FT TH 66 FT TH W 200 FT TO BEG SUBJ TO HMY EASE	2020	 	I LANCE, GALE E	1 38-029-3750 Township of Automba SECT.23 TWP-47.0 RGE-21 ACRES: 1.83 TOWN 0F AUTOMBA COM SW COR SWI/4 SE1/4 THE ALG S SEC LIN 275 FT TH N 290 FT TH W PAR TO SEC LIN 275 FT TH S 290 FT 10 BE TO SEC LIN 275 FT TH	2020 I	\$271.78 		
OSTROM, ANTHONY A & MELISSA L	23-270-0920 City of Scanlon SECT-24 TWP- 49.0 R6E:17 ACRES: 1.03 SCTT OF SCANLON UNPLATTED BEG NW COR NW 1/4 SE:1/4 TH S 231 FT TO BEG TH S 99 FT THE 660 FT TH N 99 FT TH W 660 FT TO BEG EX THE W 156 FT THREROF EX BEG AT NW COR TH S 231 FT TH CONT S 99 FT THE 156 FT TO PT	2020	\$420.75 	NOTCH, JASON & SARA I I I I	36-033-4293 Township of Automba SECT-27 TWP-47 O REE-21 AGRES: 2-48 TOWN OF AUTOMBA PT OF E1/2 OF NW1/4 COM AT NE COR TH W 745 FT TO PT OF BEG TH S 450 FT TH E 240 FT TH N 450 FT MLT TO N LN OF NET/4 OF NW1/4 TH W 240 FT MLT TO PT OF BEG	2020	\$1251.90 I		
ITASCA PROGRESSIVE COMPANIES LLC	OF BEG TH CONT E 50 FT TH N 99 FT TH W 50 FT TH S 99 FT TO BEG DOCKET 306823 1 23-270-1260 City of Scanlon SECT:25 TWP: 49.0 RGE:17 ACRES: 1.00 CITY OF SCANLON UNPLATTED	2020	\$409.50	I HEIDEMEYER, CYNTHIA M I NEUFELD, CYNTHIA M I	I 36-033-4550 Township of Automba I SECT:28 TWP: 47.0 RGE:21 ACRES: 40.00 I TOWN OF AUTOMBA NW1/4 SE1/4 TOG WITH DRAINAGE EASE	2020 I	\$505.44 I		
CHILLOWOON NORMAN	COM NW COR E1/2 W1/2 OF NW1/4 NE1/4 TH E ALG SEC LN 208.7 IF TT OB EG TH CONT E ALG SEC LN 208.71 FT TH S 208.71 FT TH W 208.71 FT TH N 208.71 FT TO BEG	10000	1	 	39-010-0415 Township of Barnum SECT: 3 TWP: 46.0 RGE:18 ACRES: 5.00 TOWN OF BARNUM TOWNSHIP PT OF SE1/4 OF NE1/4 COM ME COR TH S 385 FT TH W 965.71 FT TH N 385 FT TH E 565.71 FT TO	2020	\$591.63		
GULLICKSON, NORMAN L	23-270-1365 City of Scanlon SECT:25 TWP: 49.0 RGE:17 ACRES: 1.62 CITY OF SCANLON UNPLATTED N 172.32 FT OF SE1/4 OF NE1/4 EX W1/2 OF W1/2 LYING W OF WHITES SEC ADD	2020	1	STABERG, DALE & ALANE	PT OF BEG 39-010-0946 Township of Barnum SECT: 6 TWP: 46.0 RGE:18 ACRES: 1.20 TOWN OF BARNUM TOWNSHIP PART OF SEI'14 OF NW1/4 OR GOVT LOT 2 COMM AT	2020	\$690.15		
KIMINSKI PAVING, INC	23-395-0020 City of Scanlon TALL PINE TRACTS PLAT: 395 LOT:1 BLOCK: 1 /	2020	\$1062.00 I	1 1 1	I NC COR OF SD NW1/4 TH W ALG N LINE OF SD I NW1/4 A DIST OF 121.65 FT TH S 1275.81 FT TH IS 28 DEG 35 MIN 50 SEC E 150 FT TH S 61 DEG 24 MIN 10 SEC W 228 FT TO ACT PT OF BEG TH RETURN N 61 DEG 24 MIN 10 SEC E ALG LAST DESC		 		
PARENTEAU, LEE I & COLETA A	23-400-0100 City of Scanlon SECT:24 TWP: 49.0 RGE:17 ACRES: .00 TEN OAKS PLAT: 400 LOT:5 BLOCK:1	2020	i 1	! ! !	LINE 228 FT TH S 1 DEG 04 MIN 10 SEC W 172.63 FT TH S 61 DEG 24 MIN 10 SEC W 229 FT TH S 68 DEG 13 MIN 18 SEC W 117 FT ML TO SHORE OF BEAR LAKE TH N ALG SO SHORE 150 FT M/L TO A LINE WHICH BEARS S 63 DEG 45 MIN 09 SEC W FROM PT OF BEG TH N 63 DEG 45 MIN 09 SEC E		 		
RUDECK, DONALD J	23-440-0160 City of Scanlon CITY OF SCANLON WHITES ADDITION PLAT: 440 LOT: 8 BLOCK: 1 DOCKET 196231	2020	i	STABERG, DALE & ALANE	ALG SD LINE 141 FT MV_TO PT OF BEG ALG SD LINE 141 FT MV_TO PT OF BEG 39-010-0947 Township of Barnum SECT: 6 TWP: 46.0 RGE:18 ACRES: 1.13 TOWN OF BARNUM TOWNSHIP	2020	\$384.13		
ARNEY, JOAN K	23-450-0140 City of Scanlon CITY OF SCANLON WHITES SECOND ADDITION PLAT: 450 LOT: BLOCK: 1 LOTS 7 & 8	2020	į	! !	PT N1/2 OF SEC 6 COMM AT N QTR COR OF SEC 6 I TH W ALG N LN 13.26 FT TH S 06 DEG 40 MIN 11 SEC E 445.11 FT TH S 15 DEG 59 MIN 36 SEC W 545.87 FT TH S 21 DEG 56 MIN 10 SEC E 117.42 FT TH S 14 DEG 59 MIN 14 SEC W 207.10 FT TH S		 		
ZEZULKA, KIMBERLY A & BRADLEY	23-450-0990 City of Scanlon CITY OF SCANLON WHITES SECOND ADDITION PLAT-450 LOT: BLOCK: 5 PT OF LOTS 4.5 & ELYING N OF FOL DESC LINE BEG AT PT ON W LINE OF BLK 5.39.92 FT NE OF SW CORT HI F PAR TO N LINE OF SE/1/4 OF NE/4 32.25 FT TO E LINE OF BLK 5.30. MUI THERE TERM	2020	 	1	28 DEG 35 MIN 50 SEC E 150 FT TH S 01 DEG 04 MIN 10 SEC W 72-63 FT TH 56 I DEG 24 MIN 10 SEC W 220 FT TO PT 0F BEG TH N 61 DEG 24 MIN 10 SEC E 220 FT TH S 01 DEG 04 MIN 10 SEC W 140 FT TH S 34 DEG 04 MIN 56 SEC W 290 97 FT 1 TH S 87 DEG 52 MIN 23 SEC W 196 FT ML T 05 HR 07 BEAR LEYTH NELY ALG SERUN 150 FT ML TO		 		
SUNDEEN, BRADLEY & KORTNEY	27-140-0610 City of Wrenshall SECT:21 TWP: 48.0 RGE:16 ACRES: 3.46 CITY OF WRENSHALL UNPLATTED S 450 FT OF SW1/4 OF SW1/4 LY W OF RR R/W EX PIPELINE EASE	2020	i	I I I JORDAN, CHARLES J & SUSAN M	INTERS WITH LN BRG S 68 DEG 13 MIN 18 SEC W FROM PT OF BEG TH N 68 DEG 13 MIN 18 SEC E 118 FT M/L. TO PT OF BEG SUBJ TO EASE 139-010-1090 Township of Barnum I SECT: 7 TWP: 46.0 RGE:18 ACRES: 2.89	1 1 1 1 1 1 1 1 1 1 1 1 1 1 1 1 1 1 1			
LOCKLING, HAROLD F	29-010-0200 City of Wright CITY OF WRIGHT ORIGINAL PLAT PLAT: 10 LOT: 1 BLOCK: 2	2020	i	1 1 1 1	TOWN OF BARNUM TOWNISHIP A TRACT OF LAND IN GOVT LT 4 DESC AS COM AT SE COR OF GOVT LOT 4 TH N 00 DEG 22 MIN 43 SEC W ON E LIN A DIST OF 2246.03 FT TO PT OF BEG TH CONT ON SAME LIN A DIST OF 417.24 FT TO NE COR OF GOVT LT 4 TH BEARING S 89 DEG		 		
LOCKLING, HAROLD F	29-010-0220 City of Wright CITY OF WRIGHT ORIGINAL PLAT PLAT: 10 LOT: 2 BLOCK: 2	2020	i	1 1 1	27 MIN 45 SEC W 210 FT M/L TO SHRLN OF LITTLE HANGING HORN LAKE TH SWRLY ON SHRLN 300 FT M/L TO PT BEARING N 64 DEG 30 MIN W FROM PT OF BEG TH S 64 DEG 30 MIN E 380 FT M/L TO PT OF BEG		 		
PYLKA, JASON ICARLTON COUNTY JOHNSON, JEFFREY C & JUDY A	29-220-0020 City of Wright	2020	4000.70 I	BARNUM ECOLOGICAL NATURE ZONE INC	1 39-010-1310 Township of Barnum 1 SECT: 8 TWP: 46.0 RGE:18 ACRES: 40.00 1 TOWN OF BARNUM TOWNSHIP SW1/4 SET/4 DOCKET 182066	2020	\$257.40 		
GAFFNEY, STEVEN D & JULIE M BLOMQUIST, MARK	SECT:19 TWP: 48.0 RGE:18 ACRES: 40.00 TOWN OF ATKINSON NE1/4 OF NW1/4 33-010-0120 Township of Atkinson	2020		I OLSON, HERBERT E	39-010-1668 Township of Barnum SECT:10 TWP: 46.0 RGE:18 ACRES: 1.59 TOWN OF BARNUM TOWNSHIP PT SE1/4 OF SE1/4 LYING BETWEEN A LN PARL TO	2020	\$24.75		
	SECT:19 TWP: 48.0 RGE:18 ACRES: 43.88 TOWN OF ATKINSON NW1/4 OF NW1/4		 	! ! !	I & 50 FT SELY OF CNTRLN OF FORMER SOO LN RR & I A LN WHICH IS PARL TO & 100 FT SELY OF CNTRLN I OF FORMER SOO LN RR SUBJ TO EASE		 		
BENSON, RYAN P	33-010-1150 Township of Alkinson SECT:22 TWP- 48.0 RGE-18 ACRES: 10.00 TOWN OF ATKINSON N 10 ACRES OF THE NE1/4 OF SW1/4	2020	 		39-020-0480 Township of Barnum SECT:27 TWP: 47.0 RGE:18 ACRES: 34.00 TOWN OF BARNUM TOWNSHIP NE1/4 SE1/4 EX N 871 20/100 FT OF E 300 FT DOCKET 182501	2020 	\$85.86 		
OMAR, ALEX OMAR, ANDREW ASPROTH, KENNY	33-010-1540 Township of Alkinson SECT:23 TWP: 48.0 RGE:18 ACRES: 40.00 TOWN OF ATKINSON NE1/4 OF SE1/4 33-010-6560 Township of Alkinson	2020		HAGGARD, ANDREW J & TRACY A 	39-020-0700 Township of Barnum SECT-28 TWP: 47.0 RGE:18 ACRES: 40.00 TOWN OF BARNUM TOWNSHIP SE1/4 SE1/4	2020 I	\$594.00		
ASPROTH, GARY ASPROTH, GARY	SECT:28 TWP: 48.0 RGE:18 ACRES: 40.00 TOWN OF ATKINSON NW1/4 OF SW1/4 33-010-6580 Township of Atkinson	2020	\$700.04 I I	I KIMINSKI, RANDAL W I KIMINSKI, RANDAL A	39-020-0800 Township of Barnum SECT:29 TWP: 47.0 RGE:18 ACRES: 40.00 TOWN OF BARNUM TOWNSHIP NW1/4 SW1/4	2020 I	\$96.57 I		
ASPROTH, KENNY ASPROTH, KENNETH	SCCT:28 TWP: 48.0 RGE:18 ACRES: 40.00 TOWN OF ATKINSON SW1/4 OF SW1/4 33-010-6600 Township of Atkinson	2020	i		39-020-0810 Township of Barnum SECT:29 TWP: 47.0 RGE:18 ACRES: 34.36 TOWN OF BARNUM TOWNSHIP SW1/4 SW1/4 EX INTER HWY 35	2020	\$155.40		
ASPROTH, GARY	SECT:28 TWP: 48.0 RGE:18 ACRES: 40.00 TOWN OF ATKINSON SE1/4 OF SW1/4 SUBJ TO EASE	!	!	I KIMINSKI, RANDAL W I I KIMINSKI, RANDAL A	1 39-020-0900 Township of Barnum SECT:30 TWP: 47.0 RGE:18 ACRES: 40.00 TOWN OF BARNUM TOWNSHIP SW1/4 NE1/4	2020	\$69.93		
BRUNEAU, RONALD	33-020-8840 Township of Alkinson SECT:34 TWP: 48.0 RGE-18 ACRES: 10.01 TOWN OF ATKINSON PT OF NW1/4 OF NW1/4 BEG NW COR THE 1044 FT TH S 417.6 FT TH W 1044 FT TH N 417.6 FT TO PT OF BEG	2020	\$1311./5 	KIMINSKI, RANDAL W I KIMINSKI, RANDAL A	39-020-1020 Township of Barnum SECT:30 TWP: 47.0 RGE:18 ACRES: 40.00 TOWN OF BARNUM TOWNSHIP I NE1/4 SE1/4	2020	\$69.93 I		
OLSON, ASHLEY L GROVER, JANET G BONG, JAMES R & KATHLEEN OLSON, ASHLEY L	33-030-0125 Township of Alkinson ATKINSON TOWN LOTS PLAT: 30 LOT: 98 LOCK: 1 NW 3S FT LYING NW OF A LN DRAWN PAR TO 8. 3S FT SW 0F NW LN 33-300-0140 Township of Alkinson ATKINSON TOWN LOTS	2020	\$900.55		39-020-1245 Township of Barnum SECT31 THP 470 REE-18 ACRES: 10.60 TOWN OF BARNUM TOWNSHIP TO SW1/4 OF SE1/4 B PT OF NW1/4 OF SE1/4 TLYING S OF MILLE LAC RD BEG AT PT ON CNTRLN OF SD RD & ELIN OF NW1/4 OF SE1/4 TH SW ALG SD CNTRLN SEP IT TH S 14 OBG 37 MIN E 833 FT TH S SB DEG 38 MIN W 96 FT TH S 0 DEG E 160 FT TH S 10 DEG E 400 FT TH S 1729 FT TO PT OF	2020	\$1202.18		
GROVER, JANET G BONG, JAMES R & KATHLEEN JOHNSON, PHILIP E ETAL	PLAT: 30 LOT: BLOCK: 1 LOTS 10 11 12 & TH PT ADJ VAC ALLEY 1 33-990-8825 Township of Alkinson 1 SECT.33 TWP: 48.0 RGC: 18 ACRES: 80.00 SEVERED MINERAL INTEREST 50 PER CENT OF ALL MINERAL INT IN E 1/2 OF 551/4 DOCKET 204989 & 237611	2020	\$18.00 	! ! !	BEG 39-020-1470 Township of Barnum SECT.32 TWP- 47 0 RGE-18 ACRES: 36.21 TOWN OF BARNUM TOWNSHIP SET/4 OF SET/4 EX NW BELL TELE EASE ON DOCKET 25707 & EX COM AT INE COR TH W 300 FT TH S 550 FT TH E 300 FT TH N 550 FT TO BEG DOCKET 209301	2020	\$170.64 \$170.64 I		
DAHL, GAIL BECK, DAVID BECK, JANE	SE-17- DOOKET 203-09 & 2-37011 36-010-1770 Township of Automba SECT:12 TWP: 47.0 RGE-21 ACRES: 5.00 TOWN OF AUTOMBA N 165 FT OF NE1/4 NE1/4	2020	\$78.75	I KIMINSKI, RANDALL W I I KIMINSKI, RANDAL A I KIMINSKI, ADAM R	209-001 39-026-0241 Township of Barnum SECT: 2 TWP: 46.0 RGE:19 ACRES: 40.00 TOWN OF BARNUM TOWNSHIP SW1/4 SW1/4	2020 2020 	\$270.00 \$270.00 		
DAHL, GAIL	36-010-1780 Township of Automba	2020		KIMINSKI, RANDALL W	39-026-0242 Township of Barnum	2020	\$1312.85		

Names of Owners, Taxpayers & Interested Parties	Description of Property	Tax Year	Total Tax + Penalties	Names of Owners, Taxpayers & Interested Parties	Description of Property	Tax Year	Total Tax + Penalties
IKIMINSKI, RANDAL A	SECT: 2 TWP: 46.0 RGE:19 ACRES: 39.92			I	TOWN OF BLACKHOOF E 264 FT OF NE1/4 OF NE1/4		
KIMINSKI, ADAM R	SE1/4 SW1/4 EX PT OF ABAND BNRR R/W			I I OGILVIE, TIMOTHY & VIDA R	48-020-0665 Township of Holyoke	2020	\$1636.18
MAISUK, MICHAEL S & LORI J	39-026-0460 Township of Barnum SECT: 3 TWP: 46.0 RGE:19 ACRES: 40.00 TOWN OF BARNUM TOWNSHIP	2020	\$19.83	1 1 1	SECT: 5 TWP: 46.0 RGE:16 ACRES: 20.00 TOWN OF HOLYOKE E 330 FT OF W 3410 FT OF N1/2 OF SEC 5 SUBJ TO EASE		
KIMINSKI, RANDALL W	SE1/4 SW1/4 SUBJ TO EASE 39-026-0500 Township of Barnum SECT: 3 TWP: 46.0 RGE:19 ACRES: 40.00	2020	\$157.50 I	I SCHULTZ, KEVIN R	1 48-020-2540 Township of Holyoke 1 SECT-16 TWP: 46.0 RGE:16 ACRES: 40.00 1 TOWN OF HOLYOKE	2020	\$438.75
KIMINSKI, RANDAL A	TOWN OF BARNUM TOWNSHIP SE1/4 SE1/4	İ		I Lucaurier della M	NE1/4 OF SE1/4		
KIMINSKI, ADAM R BERG, OSTEN W	 39-030-1060 Township of Barnum SECT:11 TWP: 46.0 RGE:19 ACRES: 4.15	2020	 \$297.29	MCCUSKEY, JUHN M	48-020-2556 Township of Holyoke SECT-16 TWP: 46.0 RGE-16 ACRES: 20.00 TOWN OF HOLYOKE W1/2 OF E1/2 OF W1/2 OF SE1/4	2020	\$447.75
EUERLE, DEBRA M	TOWN OF BARNUM TOWNSHIP N 10 RODS OF NE1/4 OF NE1/4 EX I-35 R/W 39-030-1280 Township of Barnum SECT:11 TWP: 46.0 RGE:19 ACRES: 2.68	2020	\$476.20	I STEAD, RONALD S & JANA	48-020-2745 Township of Holyoke SECT:17 TWP: 46.0 RGE:16 ACRES: 10.00 TOWN OF HOLYOKE S1/2 OF NW1/4 OF NW1/4 SUBJ TO EASE EX S 330	2020	\$497.25
	TOWN OF BARNUM TOWNSHIP PART OF GOVT LOT 2 COMM AT SW COR OF SD GOVT LOT 2 TH S 89 DEG 40 MIN 05 SEC E ALG S LN OF	į	i i	1	FT THEREOF		
	SD GOVT LOT 2 & S LN OF PLAT OF EAGLE RIDGE 902.93 FT TO CENTER OF CO RD 138 TH N 15 DEG 18 MIN 59 SEC E ALG SD CENTER LN & E LN OF SD PLAT 80.74 FT TO PT OF BEG OF TRACT HEREIN			JOHNSON, JENNIFER L I JOLSON, MICHAEL D	48-020-2757 Township of Holyoke SECT:17 TWP: 46.0 RGE:16 ACRES: 10.00 TOWN 0F HOLYOKE S1/2 0F S1/2 0F SW1/4 0F NW1/4	2020 I	\$779.22
	DESC TH CONT N 15 DEG 18 MIN 59 SEC E ALG SD LAST LN 236.03 FT TH S 89 DEG 40 MIN 05 SEC E PAR TO S LN OF SD GOVT LOT 2 A DIST 0F 451 FT M/L TO SHORE OF HANGING HORN LAKE TH S ALG SD I SHORE 228 FT M/L TO INTER WITH LN BEARING S	 		HALSETH, WAYNE A & DAVONNE I	48-020-3485 Township of Holyoke SECT:21 TWP: 46.0 RGE:16 ACRES: 20.00 TOWN OF HOLYOKE E1/2 OF NW1/4 OF SW1/4	2020	\$564.20
	89 DEG 40 MIN 05 SEC E FROM PT OF BEG TH N 89 DEG 40 MIN 05 SEC W 546 FT M/L TO PT OF BEG DOCKET 264432	1		PEARSON, DUANE B	48-020-5250 Township of Holyoke SECT:32 TWP: 46.0 RGE:16 ACRES: 40.00 TOWN OF HOLYOKE NW1/4 NW1/4 DOCKET 309123 & 309504	2020	\$368.52
FUGLESTAD, JAMES R & TAMARA K IBUSSIERE, DONALD M & ANDREA L	39-047-0170 Township of Barnum BAY VIEW ON LITTLE HANG HORN LK 3RD ADD PLAT: 47 LOT: 12 BLOCK: 2	2020		MCCUSKY, NORMAN & DOROTHY	I	2020	\$15.75
RAY, ROBERT & SHARON	39-050-0320 Township of Barnum BEAR LAKE HOMESITES	2020	\$1686.09	I WALLACE, ALBERT H JR	DOCKET T 11124 51-010-0530 Township of Kalevala	2020	\$592.78
	PLAT: 50 LOT: 16 BLOCK: DOCKET 284702 & THE ADJOINING PORTION OF OAK LANE WHICH IS VACATED ON DOCKET 257044	!		BEAMAN, DANIEL	SECT: 4 TWP: 47.0 RGE:20 ACRES: 38.25 TOWN OF KALEVALA NW1/4 NE1/4 LT 2	2020 	\$392.76
RAY, ROBERT & SHARON	39-050-0340 Township of Barnum BEAR LAKE HOMESITES PLAT: 50 L0T: 17 BLOCK: DOCKET 284702 & THE ADJOINING PORTION OF OAK LANE WHICH IS VACATED ON DOCKET 257044	2020	\$316.82 	I MATTSON, ROBERT E JR I	51-030-1870 Township of Kalevala SECT:12 TWP: 47.0 RGE:20 ACRES: 17:12 TOWN OF KALEVALA NE1/4 OF NE1/4 EX S 330 FT OF N 920 FT OF E 660 FT THEREOF & EX N 590 FT OF NE1/4 OF	2020	\$672.70
HUGHES REVOCABLE TRUST AGREEMENT HUGHES, BARBARA L	39-180-0120 Township of Barnum METHODIST ASSEMBLY GROUNDS PLAT: 180 LOT: 6 BLOCK:	2020	\$271.78 I	I I I LIIMATAINEN, GERALD J & CLAUDINE A I	NE1/4 THEREOF 1 51-030-1890 Township of Kalevala 1 SECT-12 TWP: 47.0 RGE:20 ACRES: 40.00	2020	\$384.13
HUGHES REVOCABLE TRUST AGREEMENT	DOCKET 266580 & 266581 39-180-0140 Township of Barnum METHODIST ASSEMBLY GROUNDS	2020	\$446.19	NUMMELA, COLIN	TOWN OF KALEVALA SW1/4 NE1/4 51-038-2770 Township of Kalevala	2020	\$141.05
HUGHES, BARBARA L HUGHES REVOCABLE TRUST AGREEMENT	PLAT: 180 LOT: 7 BLOCK: DOCKET 266580 & 266581 39-180-0160 Township of Barnum	2020		! !	SECT:17 TWP: 47.0 RGE:20 ACRES: 1.0 1 TOWN OF KALEVALA 1 COM AT NW COR NW1/4 SW1/4 TH E 209 FT TH S 1 209 FT TH W 209 FT TH N 209 FT BEG EX MIN INT		1
HUGHES, BARBARA L	METHODIST ASSEMBLY GROUNDS PLAT: 180 LOT: 8 BLOCK: DOCKET 266580 & 266581			NUMMELA, COLIN	SUBJ TO HWY & 73 EASE 51-038-2870 Township of Kalevala SECT:18 TWP: 47.0 RGE:20 ACRES: 40.00	2020	\$333.00
HOVERSON, VIRGINIA M	42-010-0490 Township of Beseman SECT: 4 TWP: 49.0 RGE:21 ACRES: 39.47 TOWN OF BESEMAN TOWNSHIP NE1/4 NE1/4 LT 1	2020		NUMMELA, CORY S I NUMMELA, KIRK D	TOWN OF KALEVALA SW1/4 NE1/4 DOCKET 289869		
SUHONEN, JEFFREY E & THERESA L	42-010-3400 Township of Beseman SECT:22 TWP: 49.0 RGE:21 ACRES: 40.00 TOWN OF BESEMAN TOWNSHIP SW1/4 NE1/4 DOCKET 296664	2020	\$216.00 	TURAN, DAVID A	51-042-3082 Township of Kalevala SECT-19 TWP- 47.0 RGE:20 ACRES: 2.50 TOWN OF KALEVALA NE1/4 OF NW1/4 OF NE1/4 OF NW1/4	2020	\$285.27
SUHONEN, JEFFREY E & THERESA L	42-010-3420 Township of Beseman SECT:22 TWP: 49.0 RGE:21 ACRES: 40.00 TOWN OF BESEMAN TOWNSHIP NE1/4 NW1/4 DOCKET 296664	2020	\$151.20 	OLSON, TINA L	51-056-3864 Township of Kalevala SECT:23 TWP: 47.0 RGE:20 ACRES: 5.00 TOWN OF KALEVALA W1/2 OF W1/2 OF E1/2 OF SW1/4 OF SW1/4 DOC 175686	2020	\$121.50
SUHONEN, JEFFREY E & THERESA L	42-010-3430 Township of Beseman SECT:22 TWP: 49.0 RGE:21 ACRES: 40.00 TOWN OF BESEMAN TOWNSHIP NW1/4 NW1/4 DOCKET 296664	2020			51-056-4330 Township of Kalevala SECT:26 TWP: 47.0 RGE:20 ACRES: 40.00 TOWN 0F KALEVALA NE1/4 SW1/4 DOCKET 218653	2020	\$817.48
SUHONEN, JEFFREY & THERESA	42-010-3440 Township of Beseman SECT:22 TWP: 49.0 RGE:21 ACRES: 35.98 TOWN OF BESEMAN TOWNSHIP SW1/4 NW1/4 EX MINERAL INT EX BEG AT NW CORN TH S 500 FT TH E 350 FT TH N 500 FT TH W 350	2020	\$179.28 	MEHR, BRYAN	51-056-5227 Township of Kalevala SECT:31 TWP: 47.0 RGE:20 ACRES: 20.57 TOWN OF KALEVALA E 683.9 FT OF GOVT LOT 4 OR SW1/4 OF SW1/4	2020	\$702.90
SUHONEN, JEFFREY E & THERESA L	FT TO PT OF BEG SUBJ TO EASE DOCKET 298392 42-010-3460 Township of Beseman SECT:22 TWP: 49.0 RGE:21 ACRES: 40.00 TOWN OF BESEMAN TOWNSHIP	2020	\$144.72	I KISLER, BOBBY DEE C & TARA J I I I	1 51-056-5340 Township of Kalevala 1 SECT:32 TWP: 47.0 RGE:20 ACRES: 10.00 1 TOWN OF KALEVALA COM AT SE COR OF LOT 11 TH N 40 RDS TH W 40 RDS TH S 40 RDS TH E 40 RDS TO BEG	2020	\$514.66
SUHONEN, JEFFREY & THERESA	NE1/4 SW1/4 DOCKET 296664 42-010-3470 Township of Beseman SECT:22 TWP: 49.0 RGE:21 ACRES: 40.00 TOWN OF BESEMAN TOWNSHIP	2020	\$213.84 I	I JULIAN, TRACY E & RAYMOND A	51-056-5830 Township of Kalevala SECT:34 TWP: 47.0 RGE:20 ACRES: 40.00 TOWN OF KALEVALA	2020	\$14.84
SUHONEN, JEFFREY E & THERESA L	NW1/4 SW1/4 EX MINERAL INT ON DOCKET 298392 42-010-3510 Township of Beseman SECT:22 TWP: 49.0 RGE:21 ACRES: 40.00 TOWN OF BESEMAN TOWNISHIP	2020	\$153.36	I I VANGUILDER, ROBERT J & APRIL L I	TH N 390 FT OF TH E 1117 FT OF SE1/4 OF SE1/4 51-056-5920 Township of Kalevala SECT:35 TWP: 47.0 RGE:20 ACRES: 40.00 TOWN OF KALEVALA NE1/4 OF SW1/4	2020	\$560.25
CHRISTIAN, GREGORY S	NW1/4 SE1/4 DOCKET 296664 45-016-0363 Township of Blackhoof	2020		I ATKINS, RONALD M	57-010-0425 Township of Lakeview SECT: 3 TWP: 48.0 RGE:21 ACRES: 5.00	2020 I	\$498.78
	SECT: 3 TWP: 47.0 RGE:17 ACRES: 5.74 TOWN OF BLACKHOOF S 500 FT OF N 1300 FT OF E 500 FT OF E1/2 OF NE1/4			1	TOWN OF LAKEVIEW N 467 FT OF E 467 FT OF NW1/4 SE1/4 SUBJ TO EASE		
MILBERGER, MARIA P	45-016-0390 Township of Blackhoof SECT: 3 TWP: 47.0 RGE:17 ACRES: 40.00 TOWN 0F BLACKHOOF SE1/4 NEI/4	2020	\$677.25 I	OLSON, MORRIS T	57-010-0475 Township of Lakeview SECT: 5 TIMP: 48.0 RGE:21 ACRES: 17.72 TOWN OF LAKEVIEW W 660 FT OF NW1/4 OF NE1/4 OR GOVT LT 2	2020	\$276.75
WARD, MARIE ANN	45-016-0480 Township of Blackhoof SECT: 3 TWP: 47.0 RGE:17 ACRES: 40.00 TOWN 0F BLACKHOOF NE1/4 OP SE1/4	2020	\$848.25	I OLSON, IRENE J	57-010-0970 Township of Lakeview SECT: 7 TIMP: 48.0 RGE:21 ACRES: 36.93 TOWN OF LAKEVIEW SW1/4 OF SW1/4 EX PT LYING NW OF HWY 210 DOCKET 215155 SUBJ. TO HWY 210 EASE	2020 	\$1981.21
HABHEGGER, NICHAL L VENER, TIMOTHY	45-036-2340 Township of Blackhoof SECT:14 TWP: 47.0 RGE:17 ACRES: 40.00 TOWN OF BLACKHOOF	2020	\$235.32 ₁	I GEHRKE, CAROL J	I 60-026-0570 Township of Mahtowa I SECT: 4 TWP: 47.0 RGE:18 ACRES: 36.51 I TOWN OF MAHTOWA	2020 I	\$1870.54
HABHEGGER, NICHAL L	NE1/4 OF NW1/4 45-036-2350 Township of Blackhoof SECT:14 TWP: 47.0 RGE:17 ACRES: 6.38	2020	\$640.47 I	GOLEN, ROBERT C	FRACTIONAL NW1/4 OF NW1/4 EX UND 1/2 MIN INT 60-026-1375 Township of Mahtowa SECT: 8 TWP: 47.0 RGE:18 ACRES: 1.61	2020	\$1818.46
LOUZEK, KRISTIN B	TOWN OF BLACKHOOF TH PT OF NWI/14 NWI/14 LYING W OF CNTRLN OF CO RD 103 EX S 800 FT THEREOF SUBJ TO EASE 45-036-2502 Township of Blackhoof	2020	l I I I I \$971.56	1 	TOWN OF MAHTOWA PT NE1/4 OF SE1/4 BEG AT PT ON OTR LN 16.5 FT W OF OTR POST BTWN SEC 8 & 9 TH S 100 FT TH S 42.25 DEG W 205 FT TH N S 3 DEG W 205 FT TH N N S 38.5 DEG E 158 FT TO OTR LN THE 222.8 FT TO		
	49-00-2002 TOWNSHIP OF BACKRIOOD SECT-15 TWP: 47.0 RGE-17 ACRES: 5.00 TOWN OF BLACKHOOF BEG AT NE COR OF SE1/4 OF NE1/4 TH S 430 FT TH W 506.5 FT TH N 430 FT TO N LINE TH E 506.5 FT TO PT OF BEG SUBJ TO EASE	 			36.5 DEGE 150 TH OLIN EN THE 222.5 FT 10 BEG & PT OF NE1/4 OF SET 1/4 BEG AT PT 16.5 FT W & 100 FT S OF OTR CORN BTWN SEC 8 & 9 TH S 42.25 DEG W 250 FT TH N 62.50 DEG E 188.33 FT 1 TO PT 100 FT S OF PT OF BEG TH N 100 FT TO PT 1 OF BEG		! ! !
MOHAWK, PETER L & CATHERINE L	45-050-3395 Township of Blackhoof SECT.20 TWP: 47 0 RGE-17 ACRES: 36.60 TOWN 0F BLACKHOOF NW1/4 NE1/4 EX COM NW COR OF NW1/4 OF NE1/4 TH ERLY 586 FT TO PT OF BEG TH CONT ERLY 330 FT TH SRLY 450 FT TH WRLY 330 FT TH NRLY 450	2020	\$344.10	JOHNSON, BROC A DAVIS, RODNEY & DEBBIE	60-026-1630 Township of Mahtowa SECT: 9 TWP: 47.0 RGE:18 ACRES: .17 TOWN 0F MAHTOWA ST AT NE COR OF LET 4 BLK TWNSTE OF NEW ST AT NE COR OF LET 4 BLK TWNSTE OF NEW MAHTOWA SE ALG S BD LIN OF SO AWE 50 FT TH AT NT ANG SW 155 5/10 FT TH NW 50 FT TO PT OF	2020	\$26.04
THOMPSON, DIANA J	FT TO PT OF BEG 45-058-4415 Township of Blackhoof SECT:26 TWP: 47.0 RGE:17 ACRES: 8.00	2020	I I		INT WITH SE BD LIN OF LOT 4 BLK 8 AND ALLEY ADJOINING TH NE AT RT ANG ON LOT LINE TO BEG BEING IN SE1/4 NW1/4		

Names of Owners, Taxpayers & Interested Parties	Description of Property	Tax Year	Total Tax + Penalties	Names of Owners, Taxpayers & Interested Parties	Description of Property	Tax Year	Total Tax + Penalties
BUELL, BENJAMIN & SHEILA I I	60-034-3060 Township of Mahtowa SECT:17 TWP: 47.0 RGE:18 ACRES: 40.00 TOWN OF MAHTOWA SE1/4 NE1/4	I 2020 I I	\$371.29 	[] 	 SECT: 4 TWP: 46 D RGE: 20 ACRES: 4.95 TOWN OF SILVER TOWNSHIP COM SE COR SEI/4 SW1/4 TH N 22 RDS TH W 36 RDS TH S TO PT OF INTERS WITH S BD LINE TH E ALG S BO D FSC 4 TO BEG SUBJ TO HWY 73 EASE 	1	
FORTMAN, WILLIAM J	60-034-3217 Township of Mahtowa SECT:18 TWP: 47.0 RGE:18 ACRES: 5.68 TOWN OF MAHTOWA BEG SW COR SE1/4 OF SE1/4 TH N 70 RODS TH AT	2020	\$136.96 I	HATTENBERGER, BENJAMIN	66-016-1030 Township of Silver SECT: 7 TWP: 46.0 RGE:20 ACRES: 40.00 TOWN OF SILVER TOWNSHIP	2020	\$326.48
1 1 1	RT ANG E TO RY R OF W TH SW AND PAR WITH R/W TO PL OF BEG DDCKET 172346 & EX COM AT SW COR OF E1/2 OF SE1/4 TH N 1229.9 FT TH SERLY 120 DEG 16 MIN 30 SEC RT TO SERLY R/W LINE OF HWY	1	1	II I SPODEN, HELEN B II I TRAN, MARK HOANG & TUYET BACH-THI	SE1/4 NE1/4 EX 1/2 MIN INT 66-016-1305 Township of Silver	I I I 2020	I I I \$199.02
1 	61 & PT OF BEG TH CONT SERLY TO NWRLY RW LINE OF BNRR TH NERLY ALG SD R/W LINE TO A LINE DRAWN E AT RT ANG TO W LINE OF SD E1/2 OF SE1/4 FROM AT PT 1155 FT 70 RDS N OF SW		i I		SECT: 8 TWP: 46.0 RGE:20 ACRES: 10.24 TOWN OF SILVER TOWNSHIP N 440 FT OF E 1013 FT OF NE1/4 OF SE1/4		, , , , , , , , , , , , , , , , , , ,
	COR THEREOF TH W ALG SD LINE TO SERLY R/W LINE OF SD HWY TH SWRLY ALG SERLY R/W LINE TO PT OF BEG SUBJ TO HWY 61 EASE EX MIN INT	i	 	I YOUNGDAHL, CARRIED & RONALD R	I 66-016-2400 Township of Silver I SECT-14 TWP: 46.0 RGE-20 ACRES: 40.00 I TOWN OF SILVER TOWNSHIP SW1/4 SE1/4 DOCKET 269955	2020	\$943.95 I
FORTMAN, WILLIAM J	60-042-3907 Township of Mahhova SECTI-18 TWP-47 OR BET-18 ACRES: 10.02 TOWN OF MAHTOWA THE PTO FOLL PARGEL WHICH LIES IN THE SW1/4 OF SET4/4 AND IS DESC AS PT OF SW1/4 OF SET/4 AND SET-14 SP4/14 YE SPERLY OF CHITALIU OF HWY 61 AND LS WHISH OF FORWELY FOR WILL OF HWY 61 AND LS WHISH OF FOLL DESC LIE COM AT SW COF OF SET/4 OF SET/4 TH NRLY ALG W LN OF SET/4 OF SET/4 AD ISTO 12 259 OF TH SET/4 DEFL 120 DEG 16 AND MISH OS SEC TO RIGHT A DIST OF 120 DEG 16 AND MISH OS SEC TO RIGHT A DIST OF 15 PTO FE SON THE SET OF THE SET/4 VA ID LAST DESC COURSE TO INWILL YEW OF FIR AND THERE TERM EX COOM AT SE CORD OF SEC 18 TH W ON SEC LN 1986 FT TO PT OF BEST HAT RT AND N B 4 FT TH DEFL TO LEET AT AND OF 51 DEG 00 MINI A DIST OF 188 FT ML TO R AND OF HWY 61 TH SWIRTLY ON RWW 265 FT ML TO S LN OF SEC 18	2020	Subd./9	HALL, JENNIFER L	66-016-2670 Township of Silver SECT-16 TUP, 46.0 RGE-20 ACRES: 17.90 TOWN OF SILVER TOWNSHIP/4 SUBJ TO HWY 73 FASKE EX THE PT OF GOVIT IZ 2 DESC AS COM AT N OTR COR SEC 16 TH S 00 DEG 06 MM 28 SEC 6 ALG. NOS OTR LING RE. 10 PG 607T LIZ 2 BIST OF 2038 FT TO PT OF BEG TH CONT S ALG E LN OF COVIL 12 A DIST OF 308 E7 TIM TO SEC 10 BIST OF OVER 11 2 A DIST OF 308 E7 TIM TO SEC 10 BIST OF MIN 28 SEC W 506 FT MIL TO SHAIL OR ACTIVE WITH HINLY ALG SHAIL A DIST OF 306 FT MIL TO WITH HINLY ALG SHAIL A DIST OF 306 FT MIL TO WITH HINLY ALG SHAIL A DIST OF 306 FT MIL TO WITH HINLY ALG SHAIL A DIST OF 306 FT MIL TO WITH HINLY ALG SHAIL A DIST OF 306 FT MIL TO WITH HINLY ALG SHAIL A DIST OF 306 FT MIL TO WITH HINLY ALG SHAIL A DIST OF 306 FT MIL TO WITH TO TO TO THE SEC TH S 30 DEG 06 MIN 28 SEC WITH TO THE THE TO THE	2020	\$732.24
 	THE 261 FT MLT OPT OF BEG AND EX TH PT LY NRLY OF FOLL DESC. IN COM AT SW COR OF SE1/4 OF SE1/4TH N TO RNS TO PT OF BEG OF LN TH ERLY 140 FT TO RNW OF ST PAUL & DULUTH RR AND SO IN THERE TERM	 	i i		SHRIN OF KETTLE RVR TH SRIY ALG SHRIN 390 FT M/L TO S IN OF GOVT LT 2 TH ERLY ALG SD S IN 1837 FT M/L TO SC COR OF GOVT LT 2 TH NRLY 1304.89 FT TO PT OF BEG	1 1 1	
SCHLAFER, MELVIN L	AND SO UN THERE LERM 60-052-3881 Township of Mahtowa SECT:22 TWP: 47.0 RGE:18 ACRES: 18.93 TOWN 0F MAHTOWA UND 1/2 INT SWI1/4 OF NE1/4 N AND W OF	1 2020 1	i	HOLT, DYLAN E	66-016-2930 Township of Silver SECT:18 TWP: 46.0 RGE:20 ACRES: 40.00 TOWN OF SILVER TOWNSHIP NE1/4 NE1/4 DOCKET 306131	2020 1	\$990.00 1
I I I Schlafer, Melvin L	MILITARY ROAD EX COM SW COR TH N 200 FT TH E 50 FT TH SE 60 DEG TO PT OF INTERS WITH S LN TH W ALG S LINE TO BEG	I I I 2020	 	I HOLT, DYLAN E I I I I	66-016-2940 Township of Silver SECT:18 TWP: 46.0 RGE:20 ACRES: 40.00 TOWN OF SILVER TOWNSHIP NW1/4 NE1/4 DOCKET 306131	I 2020 I I	\$321.20
 	SECT-22 TWP- 47.0 RGE:18 ACRES: 4.50 TOWN OF MAHTOWA UND 1/2 INT IN THE SET/4 OF NE1/4 LYING NORTH OF THE MILITARY ROAD OR HWY RUNNING NE/SW	1	1	GRIMM, ROBERT A	I 66-016-3480 Township of Sliver I SECT:20 TWP: 46.0 RGE:20 ACRES: 32.80 I TOWN OF SILVER TOWNSHIP I THAT PT OF SI/2 OF SE1/4 LY WITHIN THE FOLL DESC PARCEL BEG NE COR OF NI/2 OF NE1/4 SEC	2020 1	\$1371.60 I
SCHLAFER, MELVIN L	60-052-3901 Township of Mahtowa SECT-22 TWP: 47.0 RGE:18 ACRES: 40.00 TOWN OF MAHTOWA UND 1/2 INT NE1/4 OF NW1/4 EX 1/2 MINERAL INT	2020	i	; 	29 TH SRLY ALG E LN 1297.54 FT ML TO SE COR OF NH 172 OF NE1 /4 TH SRLY 1542.06 FT ML TO INTERS WITH W LN OF E 1541 FT OF N1/2 OF NE1/4 TH N 01 DEG 05 MIN 27 SEC W 1967.74 FT TH N 60 DEG 51 MIN 27 SEC W 1986.68 FT TO W LN		
I SCHLAFER, MELVIN L	60-052-3911 Township of Mahtowa SECT-22 TWP- 47 0 RGE-18 ACRES: 27.49 TOWN 0F MAHTOWA UND 1/2 INT TWI 1/4 0F NW1/4 EX INTERS HWY 35 RW EX 1/2 MINERAL INT	1 2020 1 1	 		OF E 2400 FT OF S1/2 OF SS1/4 OF SSC 20 TH INDEX ALG LAST DESC W LINE A DIST OF 363 FT IM/L TO CNTRL OF HWY 27 TH ERLY 2400 FT M/L TO E LN OF S1/2 OF SS1/4 TH SRLY 644 FT M/L TO PT OF BEG	 	
SCHLAFER, MELVIN L	60-052-3921 Township of Mahtowa SECT-22 TWP- 47.0 RGE-18 ACRES: 40.00 TOWN 0F MAHTOWA UND 1/2 INT SW1/4 OF NW1/4 EX HWY R/W EX 1/2 MINERAL INT	1 2020 1	I \$247.50 I	GRIMM, ROBERT A	66-016-4910 Township of Silver SECT:29 TWP: 46.0 RGE:20 ACRES: 47.80 TOWN OF SILVER TOWNSHIP I THAT PT OF N1/2 OF NE1/4 LY WITHIN THE FOLL DESC PARCEL BEG AT NE COR OF N1/2 OF NE1/4 TH	2020 1	\$285.12 I
SCHLAFER, MELVIN L	60-052-3931 Township of Mahtowa SECT-22 TWP- 47.0 RGE-18 ACRES: 37.91 TOWN OF MAHTOWA UNIO 1/2 INT SE1/4 OF NW1/4 EX S 200 FT OF E 400 FT EX PT S AND E OF MILITARY RD EX 1/2 MINERAL INT	2020 1	\$315.00 I I I		SRLY ALG E LM 1297.54 FT MM. TO SE COR OF NINZO F NEIL'ATH SRLY 1542.06 FT MM. TO INTERS WITH W.LM OF E 1541 FT OF NINZ OF NINZ OF NINZ OF SELVEN THE NINZ SECW 1906.08 FT TO W.LM OF E 5541 OF SECW 1906.08 FT TO W.LM OF E 2400 FT OF STLZ OF SELVEN OF SEC 20 TH NINZ OF SELVEN OF SEC 20 TH NINZ OF SELVEN OF SEC 20 TH NINZ ON CONTROL OF MW. 27 THE RICH 2400 FT MM. TO CONTROL OF MW. 27 THE RICH 2400 FT MM. TO CONTROL OF MW. 27 THE RICH 2400 FT MM. TO CONTROL OF MW. 27 THE RICH 2400 FT MM. TO	 	
PREST, JAMES T	60-990-0825 Township of Mahtowa SECT: 5 TWP: 47.0 RGE:18 ACRES: 40.00 SEVERED MINERAL INTEREST 100% MIN INT IN SE1/4 SW1/4	2020 1	\$18.00 I	I I I I I BIRCH GROVE NORWEGIAN LUTHERN LADIE	E LN 0F S1/2 0F SE1/4 TH SRLY 644 FT M/L TO PT 0F BE6 66-016-5930 Township of Silver 5 SECT:35 TWP: 46.0 RGE:20 ACRES: .50	2020	I I I \$78.75
HILDRETH, BRAD 	63-010-0115 Twishp of Moose Lake SECT-25 TWP- 46 RGE-18 ACRES: 20.00 TOWN OF MOOSE LAKE S1/2 OF SW1/4 OF SW1/4	1 2020 1 1	 		TOWN OF SILVER TOWNSHIP COM AT PT ON SEC IN 147.6 FT E OF NW COR OF NE1/4 OF SEC 35 TH RUN DUE S 147 FT 6 IN TH DUE W 147 FT 6 IN TO W SEC LINE OF NE1/4 TH DUE N 147 FT 6 IN ALG W SEC LIN TO NW COR OF	 	
GANTT, BRAD K I I LUKE, STACEY I	63-010-0990 Twiship of Moose Lake SECT-21 TWP: 46 RGE:18 ACRES: 40.00 TOWN OF MOOSE LAKE SW1/4 NE1/4	1 2020 1 1	I I I	I I I JOHNSON, DUANE L REVOCABLE TRUST	NE1/4 TH E 147 FT 6 IN TO PT OF BEG 69-020-1160 Twp of Silver Brook SECT:26 TWP: 48.0 RGE:16 ACRES: 5.00 TOWN OF SILVER BROOK	1 2020 1	\$1113.75
GANTT, BRAD K LUKE, STACEY	63-010-1000 Twiship of Moose Lake SECT-21 TWP: 46 RGE:18 ACRES: 40.00 TOWN OF MOOSE LAKE SE1/4 NE1/4	1 2020 1 1	i	I I I EVAZICH, PENNY A & RICH J	N1/2 E1/2 W1/2 NW1/4 NW1/4 69-020-1775 Twp of Silver Brook SECT:28 TWP: 48.0 RGE:16 ACRES: 2.50 TOWN OF SILVER BROOK	I I 2020 I	I I \$516.46 I
I THIELBAR, SCOTT A I I ROUVEL, JASON C & RACHEL L I	63-010-1210 Twishp of Moose Lake SECT:32 TWP- 46.0 RGE:18 ACRES: 40.00 TOWN OF MOOSE LAKE NE1/4 SW1/4	I 2020 I I	I I	I I I I METCALF, RANDALL S & ROBIN R I I	S 247.50 FT OF E 440 FT OF SE1/4 OF SE1/4 1 69-020-2486 Twp of Silver Brook SECT:33 TWP: 48.0 RGE:16 ACRES: 5.03 TOWN OF SILVER BROOK	1 1 2020	I I \$441.00
BROWN, WESLEY & TRESTA	63-010-1830 Twinshp of Moose Lake SECT:36 TWP: 46.0 RGE:18 ACRES: 20.00 TOWN OF MOOSE LAKE I S1/2 OF NW1/4 NW1/4	2020) \$1704.72 	II II II THILMANY, RONALD D	E1/2 OF E1/2 OF N1/2 OF NW1/4 OF NE1/4 69-020-3008 Twp of Silver Brook SECT:35 TWP: 48.0 RGE:16 ACRES: .31	1 2020	I I \$49.50
WALKER, JAMIE H	63-022-1657 Twnshp of Moose Lake SECT-18 TWP- 46 0 RGE-19 0 CRES: 5.00 TOWN 0F MOOSE LAKE W1/2 0F NE1/4 0F NW1/4 0F NE1/4	2020	\$2796.75 I		TOWN OF SILVER BROOK STAT PT ON N. IN OF SE1/4 OF SW1/4 WHERE N IN INTERS W.IN OF RW OF HWY 23 TH S. ALG SD RW 400 FT TO PT OF BEGT THAT TRANG WRLY 132 FT TH SRLY 100 FT TH ERLY 132 FT TO W. LN	 	
WARD, FREDERICK E FUGLESTAD, LARRY & DARLENE	63-022-2372 Twnshp of Moose Lake SECT-22 TWP- 46.0 RGE-19 ACRES: 1.93 TOWN OF MOOSE LAKE COMM AT PT ON E LINE OF NW1/4 OF SW1/4 WHICH IS 110 FT S AT RT ANG TO HWY 27 TH W PAR TO	1 2020 1	I \$5154.96 I	I I ENGELE, CARL W JR	OF HWY 23 TH N ALG HWY 100 FT TO PT OF BEG 1 72-010-0400 Township of Skelton I SEOT: 3 TWP: 47.0 RGE:19 ACRES: 11.56 I TOWN OF SKELTON W 765 FT OF W1/2 OF S1/2 OF S1/2 OF SW1/4	1 2020 1	\$210.49 I
 	CNTR OF SD HWY A DIST OF 25 FT TO PT OF BEG TH CONT ON SAME LN 280 FT TH RT ANG S 300 FT TH RT ANG E 280 FT TH RT ANG N 300 FTTO PT OF BEG TOG WITH EASE FOR INGRESS & EGRESS SPLIT FROM PARCEL 2370 DOCKET 296748	 	 	I I I BASSETT, DAVID M III & MORGAN K I I	72-040-2850 Township of Skelton SECT:18 TWP: 47.0 RGE:19 ACRES: 33.13 TOWN OF SKELTON FRACTIONAL NW1/4 OF SW1/4	2020	\$463.50
I ANDERSON, DOUGLAS C & DIANE B I	63-022-2800 Twnshp of Moose Lake SECT-25 TWP- 46.0 RGE:19 ACRES: 20.00 TOWN OF MOOSE LAKE S1/2 NW1/4 SE1/4	1 2020 1	I I	RUPORT, LYLE	72-070-4300 Township of Skelton SECT-26 TWP: 47.0 RGE:19 ACRES: 20.00 TOWN OF SKELTON W1/2 SE1/4 SW1/4	1 2020 1	\$976.50
KONIESKA, ROBERT C & MONIKA G KONIESKA, ANTHONY W KONIESKA, RONALD P WILSON, RYAN	63-022-4221 Twrishp of Moose Lake SECT:33 TWP: 46.0 RBC:19 ACRES: 13.26 TOWN OF MOOSE LAKE SE1/4 SW1/4 LVING AND BEING WRLY OF PRESENT LOCATED AND EXISTING HMY RAW KNOWN AS HWY 35 63-180-0020 Twrishp of Moose Lake LAIRN PLAT: 180 LOT: 1 BLOCK:	2020	\$333.00 	CHENEY, VERNON & SANDRA	72-090-5037 Township of Skelton \$ECT-31 TWP. 47.0 RGE:19 ACRES: 26.21 TOWN 0F SKELTON 1 TH PT OF N1/2 OF S1/2 OF NEI/4 LYING S OF N 180 FT EX BEG AT 18C DOR TH N 201 FT TH S 89 DEG 33 MIN 19 SEC W 152.97 FT TH N 57 DEG 26 MIN 41 SEC W 187 FT TH W 566.67 FT TH S 300.44 FT ML TO SLN OF N1/2 S1/2 WE1/4 TH S 497.25 FT ML TO PT OF BEG SUBLIT DE ASE & BEG	2020 1 1 1 1	\$1607.14 I I I I
I I DEE, PAULINE K	63-205-0200 Twnshp of Moose Lake 1975 ADDITION TO LAZY PINES PLAT: 205 LOT: 1 BLOCK: 2	1 1 2020 1	\$143.38	I I	NE COR OF SE1/4 OF NE1/4 TH W 624 FT TH S 180 I FT TH E 624 FT TH N 180 FT 175-010-1780 Twnshp of Split Rock SECT:12 TWP: 46.0 RGE:21 ACRES: 15.15	2020	
I I DEE, PAULINE K I	SUBJ TO EASE DOCKET T 9323 63-205-0220 Twinship of Moose Lake 1975 ADDITION TO LAZY PINES PLAT: 205 LOT: 2 BLOCK: 2	1 1 2020 1	\$140.17	GAULT, STEPHEN C I I I SCHUMANN, JAMES E & DENA M	TOWN OF SPLIT ROCK E 500 FT OF W 775 OF NW1/4 OF NE1/4 75-010-3240 Twnshp of Split Rock SECT:20 TWP: 46.0 RGE:21 ACRES: 39.68	I I I 2020	I I I \$578.25
MORALES, SHANNA L	DOCKET T 8813 66-016-0620 Township of Silver	2020			TOWN OF SPLIT ROCK SE1/4 OF SE1/4 EX PT OF SE1/4 SE1/4 LY N OF CNTRLN OF HWY 27	1	

Carton County 2020 Delinque	THICH	11001		OOSC Lake Olai Gazette			10, 2021
Names of Owners, Taxpayers & Interested Parties	Description of Property	Tax Year	Total Tax + Penalties	Names of Owners, Taxpayers & Interested Parties	Description of Property	Tax Year	Total Tax + Penalties
THOMPSON, STEVEN I I I	75-010-3365 Twinshp of Split Rock \$ECT:21 TWP: 46.0 RGE-21 ACRES: 5.30 TOWN OF SPLIT ROCK PT OF SE1/4 OF SW1/4 LY W OF E 892.94 FT OF SD QTR AND LY N OF CNTRLN SPLIT ROCK RVR	2020 		I I JOHNSEN, VERNON & MARILU I	FT 1 78-020-8172 Township of Thomson 1 SECT-32 TWP: 49 0 RGE-16 ACRES: 6.21 1 TOWN OF THOMSON TOWNSHIP 1 ALL THAT PART OF SET/4 LYING E OF	2020 I	\$2128.50
I	75-010-3510 Twnshp of Split Rock SECT:22 TWP: 46.0 RGE-21 ACRES: 24.55 TOWN OF SPLIT ROCK SW1/4 OF SW1/4 SUBJ TO HWY 27 EASE EX TH PT LY NRLY OF CNTRLN OF HWY 27	2020	\$63.60	I	RORBY RD	1 2020 I	\$203.89
TEASCK, STEVEN F & JANE E	75-010-3520 Twinship of Split Rock SECT:22 TWP: 46.0 RGE-21 ACRES: 31.22 TOWN OF SPLIT ROCK SE1/4 OF SW1/4 EX PT LYN OF CNTRLIN OF HWY 27 SUBJ TO HWY 27 EASE	2020	\$428.24 	WENDLAND, CORY L & HEIDI	223842 78-020-8585 Township of Thomson SECT:34 TWP: 49.0 RGE:16 ACRES: 29.93 TOWN OF THOMSON TOWNSHIP	2020	\$11171.16
I KIATOUKAYSY, BOUNTHANOM I I	75-010-4320 Twnshp of Split Rock SECT:27 TWP: 46.0 RGE:21 ACRES: 40.00 TOWN OF SPLIT ROCK SE1/4 NW1/4	2020 1	\$116.60	I I I I/VIDEEN, JAMES P	W 825 FT OF SW1/4 OF SE1/4 AND ALSO TH E 160 FT OF THE W 985 FT OF THE SW1/4 OF SE1/4 78-020-8741 Township of Thomson SECT:35 TWP: 49.0 RGE:16 ACRES: 10.64 TOWN OF THOMSON TOWNSHIP	2020 I	\$411.95
 	78-010-0941 Township of Thomson SECT: 4 TWP: 48.0 RGE:16 ACRES: 5.00 TOWN OF THOMSON TOWNSHIP W1/2 OF SE1/4 OF SE1/4 OF NE1/4 SUBJ TO EASE	2020	φ3301.04 	1	PT OF SE1/4 OF NW1/4 COM AT SE COR TH WRLY 513.01 FT TO PT OF BEG TH NRLY 500 FT TH ERLY 270.85 FT TH NRLY 255.83 FT TH WRLY 308.46 FT 1 TH NRLY 627.07 FT M/L TO N LN TH WRLY 264 FT 1 TH SRLY 1370.51 FT M/L TO S LN TH ERLY 301.94		
VAN PUYMBROUCK, RYAN D & BAYLEE I I I	78-020-0623 Township of Thomson SECT: 4 TWP: 49.0 R62-16 ACRES: 10.00 TOWN OF THOMSON TOWNSHIP 1 E1/2 OF W1/2 OF NE1/4 OF NE1/4 EX MP&L EASE 1 DOCKET 231436	2020 I		PARENTEAU, LEE I FLAIM, COLETA	FT M/L TO PT OF BEG 1 78-160-1600 Township of Thomson COUNTY AUDITORS SUBDIVISION #28 PLAT: 160 LOT: 80 BLOCK:	2020	\$3413.25
MILLERO, KALLI I I	78-020-0905 Township of Thomson SECT: 5 TWP: 49.0 RGE:16 ACRES: 5.00 TOWN OF THOMSON TOWNSHIP W 330 FT OF S 660 FT OF SE1/4 SW1/4	2020 I		¡PAZDERNIK, BARBARA & MICHAEL ! !	1 78-192-0260 Township of Thomson SECT:28 TWP: 49.0 RGE:16 ACRES: .00 ESKO ON MIDWAY FIRST ADDN PLAT: 192 LOT:13 BLOCK:1	2020 I	\$4219.01
 	78-020-1285 Township of Thomson SECT: 7 TWP: 49.0 RGE:16 ACRES: 5.00 TOWN OF THOMSON TOWNSHIP W1/2 OF SW1/4 OF SE1/4 OF SE1/4	2020			1 / 1 78-192-0280 Township of Thomson I SECT:28 TWP-30 RGE-16 ACRES: .00 ESKO ON MI-DUWAY FIRST ADDN		\$354.17
TERP, DEAN W	78-020-1391 Township of Thomson SECT: 8 TWP: 49.0 RGE:16 ACRES: 4.13 TOWN OF THOMSON TOWNSHIP S 300 FT OF E 600 FT OF NE1/4 OF SW1/4 DOCKET 304669	2020 		I I MIKETIN, JOZEF & DRAGICA	PLAT: 192 LOT:14 BLOCK:1 / 78-323-0030 Township of Thomson SECT: 5 TWP: 49.0 RGE:16 ACRES: 34.26 REGISTERED LAND SURVEY #5	1 1 1 1 1 1 1 1 1 1 1 1 1 1 1 1 1 1 1	\$555.30
ISTONEMARK, PAMELA E I I I	78-020-1761 Township of Thomson SECT:10 TWP: 49.0 RGE:16 ACRES: 10.00 TOWN OF THOMSON TOWNSHIP E1/2 OF W1/2 OF NE1/4 OF NE1/4 DOCKET 290505	2020		MIKETIN, JOZEF K & JOLENE L	I TRACT C 1 78-323-0050 Township of Thomson SECT: 5 TWP: 49.0 RGE:16 ACRES: 36.89 REGISTERED LAND SURVEY #5	2020 I	\$1046.08
DALLAGER, ISAIAH & DESIREE ICHAMBERS, DAVID L & LINDA J	78-020-1876 Township of Thomson SECT:10 TWP: 49.0 RGE:16 ACRES: 5.00 TOWN OF THOMSON TOWNSHIP W1/2 OF NE1/4 OF NE1/4 OF SW1/4 SUBJ TO EASE ACROSS S 33 FT THEREOF	2020 I I		1	TRACT E 1 78-367-0240 Township of Thomson 1 SOUTHRIDGE 1 PLAT: 367 LOT: 12 BLOCK: 1 1 DOCKET 230442	1 2020 I	\$721.74
I	78-020-2333 Township of Thomson	2020	\$618.24	CARD, BRIAN D	81-030-1060 Twnshp of Twin Lakes SECT: 5 TWP: 48.0 RGE:17 ACRES: 29.59 TOWN 0F TWIN LAKES FRACTIONAL NW1/4 0F NF1/4 FX F 104 FT & FX	2020	\$858.08
WALDBILLIG REVOCABLE TRUST, DAVID	78-020-2350 Township of Thomson SECT:13 TWP: 49.0 RGE:16 ACRES: 15.00 TOWN OF THOMSON TOWNSHIP NE1/4 OF NE1/4 EX E 825 FT	2020	\$171.20	1 1 1 1	COM AT NE COR TH S ALG E LN TO SE COR TH W 104 FT TO BEG TH CONT W 165 FT TH N PAR TO E LN TO N LN OF 40 THE 165 FT TH S TO PT OF BEG SUBJ TO CSAH #26 EASE & EX COM 300 FT S OF NW COR TH ERLY 365 FT TH S 300 FT TH W PAR		
IWALDBILLIG REVOCABLE TRUST, DAVID I I	78-020-2355 Township of Thomson SECT:13 TWP: 49.0 RGE:16 ACRES: 15.00 TOWN OF THOMSON TOWNSHIP E 495 FT OF E 825 FT OF NE1/4 OF NE1/4 DOCKET T 12894	2020	\$103.23	I I CARD, BRIAN D	WITH N LN OF OTR TO A PT ON THE W LN THEREOF 1 TH N 300 FT TO PT OF BEG 1 81-030-1063 Twinshp of Twin Lakes 1 SECT: 5 TWP: 48.0 RGE:17 ACRES: 2.51 TOWN OF TWIN LAKES	1 1 2020 I	\$598.50
WALDBILLIG REVOCABLE TRUST, DAVID	7-8-020-2357 Township of Thomson SECT:13 TWP: 49.0 RGE:16 ACRES: 10.00 TOWN OF THOMSON TOWNSHIP W 330 FT OF E 825 FT OF NE1/4 OF NE1/4 DOCKET T 12853	2020	\$1261.53	I I I I I I I I I I I I I I I I I I I	PT OF NW1/4 OF NE1/4 COM 300 FT S OF NW COR TH ERLY 365 FT TH S 300 FT TH W PAR WITH N LN OF OTR TO A PT ON THE W LN THEROF TH N 300 FT TO PT OF BEG		\$1070 FD
CHRISTENSEN, JAMES A	78-020-4216 Township of Thomson 5ECT:20 TWP: 49.0 RGE:16 ACRES: 5.05 TOWN OF THOMSON TOWNSHIP E 330 FT OF N 666.2 FT OF NW1/4 OF SE1/4 SUBJ	2020	\$86.55	ISAACSON, MARCUS & HEIDI ILASOTA, LAUREL M & ROBERT C I HALL, CATHERINE N	81-030-1570 Twnshp of Twin Lakes SECT: 7 TWP: 48.0 RGE:17 ACRES: 10.05 TOWN OF TWIN LAKES E1/2 E1/2 SE1/4 SE1/4	2020 2020	\$1678.50 \$494.34
I I I ALIINA S GRANHOLM REVOCABLE TRUST GRANHOLM, ALIINA S TRUSTEE	TO EASE 78-020-5870 Township of Thomson SECT:24 TWP: 49.0 RGE:16 ACRES: 10.00 TOWN OF THOMSON TOWNSHIP	2020	\$456.75	 	SECT: 8 TWP: 48.0 RGE:17 ACRES: 5.00 T TOWN OF TWIN LAKES I W 330 FT OF E 760 FT OF S 660 FT OF SE1/4 OF SE1/4		,
I GRANHOLM, ALIINA S TRUSTEE I I I	WM1/4 OF SELI4 SO O FR R RW 78-020-9930 Township of Thomson 58-0724 TWP- 490 RGE-16 ACRES: 15.00 TOWN OF THOMSON TOWNSHIP W1/2 OF SW1/4 OF SELI4 EX BEG AT PT 100 FT W OF WHERE HY INTERS E BDY LINE OF W1/2 OF SW1/4 OF SELI4 TH W ALG HWY 100 FT TH N ON LN PAR WITH W BDY LN OF SEC 456.6 FT THE 100 FT TH S 435.6 FT OB EGA MD E X COM AT PT WHR HWY INTERS E BDY LINE OF W1/2 OF SW1/4 OF SELI4 TH W ALG HWY 200 FT TO BEG TH W ALG HWY 100 FT TOP TH N 435.6 FT TO BEG AND EX EGA TP W ALG HWY 100 FT TOP TH N 435.6 FT TO BEG AND EX EGA AT PT ON S LN 227	2020	\$3793.16	1 1 1 1 1 1 1	3B-1303-1800 Twinsh of Twin Lakes 5ECT: 9 TWP-4 & R GELT 7 ACRES: 2:96 1 TOWN 0 F TWIN LAKES 1 SECTI 9 TWP-4 & R GELT 7 ACRES: 2:96 1 SEC W ALG N LN OF AWI/14 DE R WI/14 PT 13.88 FT 1 TH S 1 DE G5 S MIN 36 SEC E 2:23.9 FT H S 46 1 DEG 27 MIN 39 SEC E 142.56 FT TH N 89 DEG 9 1 SEC E 613.88 FT MIL TO E LN OF NWI/14 1 TH N 1 DEG 55 MIN 36 SEC W ALG E LN OF AWI/14 1 TH N 1 DEG 55 MIN 36 SEC W ALG E LN OF AWI/14 1 EX REGENE COR OF RWI/14 OF NWI/14 TH N 1 DEG 55 MIN 36 SEC W ALG E LN OF AWI/14 2 KI SEC N 15 MIN 15 SEC W ALG E LN OF S WI/14 SEC E 1 3 SEC W 3 SG S FT TH N 1 D P CO F S MIN 36 SEC E 1 382.3 FT TH N 89 DEG 9 SEC E 365.9 4 FT M/L 1 TO E LN TH N 382.3 FT TO P OF BEG	2020	\$1381.92
I	FT W 0F E LN 0F SW1/4 0F SE1/4 TH N 468.6 FT TH W 100 FT TH S 468.6 FT TO S LN THE 100 FT TO PT 0F BEG AND EX BEG AT PT 327 FT W 0F SE COR TH N 270 FT TH W 100 FT TH S 270 FT TH E 100 FT TO PT 0F BEG	 		1	B 1-030-2210 Twinshp of Twin Lakes SECT:11 TWP: 48.0 RGE:17 ACRES: 2.95 TOWN OF TWIN LAKES W 3/4 OF N1/2 OF NW1/4 NW1/4 EX W 424.66 FT THEREOF & EX E 346.18 FT OF W 770 FT OF N1/2	2020 I	\$1118.88
IDIMINO, MICHAEL A & BARBARA I I I	78-020-6245 Township of Thomson SECT:25 TWP: 49.0 RGE:16 ACRES: 14.20 TOWN OF THOMSON TOWNSHIP TH PT OF NE1/4 OF SW1/4 LY ERLY OF CNTRLN MISSION CREEK	2020 		I OLSEN, BRENT T & SONJA M	I OF NW1/4 OF NW1/4 LY S OF S R/W OF HWY I 81-030-3392 Twnshp of Twin Lakes SECT:17 TWP: 48.0 RGE:17 ACRES: 4:13 TOWN OF TWIN LAKES	2020	\$874.34
I	78-020-6277 Township of Thomson SECT:25 TWP: 49.0 RGE:16 ACRES: 5.00 TOWN OF THOMSON TOWNSHIP S1/2 SW1/4 SW1/4 SW1/4 DOCKET 263354 & 263355	2020	\$1489.44	1 1 1	COM SW COR OF SEC 17 TH ERLY 33 FT TH NRLY 887 FT TO BEGT HOUNT N 416 FT THE 416 FT TH 5 416 FT TH W 416 FTTO BEG & COM AT SW CORN 1 TH E 33 FT TH N 1303 FT TO ACT PT OF BEG TH E 416 FT TH N 17 FT M/L TO N LN OF QTR TH W 416 FT TH S TO PT OF BEG		
1	78-020-6493 Township of Thomson SECT-26 TWP 490 RGE: 18 GRES: 3.09 TOWN OF THOMSON TOWNSHIP THO F NWI/14 BES AT PT ON S RAW OF HWY 61 417.20 FT 6 OF W LINE OF SEC 26 TH CONTE 243.84 FT TH 54 164.65 FT TH W 383.84 FT TH 0.240 FT THE PAR TO RAW OF HWY 140 FT TH N 208.56 FT TO PT OF BES	2020	\$9033.69 	PARKER, SCOTT A	81-060-5180 Twinsh of Twin Lakes SECT.27 TWP- 48.0 RGE-17 ACRES: 40.00 TOWN OF TWIN LAKES 1 SW1/4 OF SW1/4 TOG WITH EASE FOR INGRESS & 1EGRESS 1 81-066-6430 Twinsh of Twin Lakes	2020	\$1033.24 \$346.68
1	78-020-6641 Township of Thomson SECT:26 TWP: 49.0 RGE:16 ACRES: .97 TOWN OF THOMSON TOWNSHIP COM SW COR SW1/4 SW1/4 TH N 603.6 FT TH E 241.5 FT TH N 208.5 FT TH W 241.5 FT TH S	2020	\$1078.56	GRIFFITH, TRACY L	SECT:35 TWP: 48.0 RGE:17 ACRES: 7.50 TOWN OF TWIN LAKES PT OF GOVT LOT 2 LYING NWRLY OF CNTRLN OF HAY LAKE RD 1 81-066-6440 Twishp of Twin Lakes		\$208.65
1	208.5 FT TO BEG EX HWY 1.78-020-7023 Township of Thomson 5ECT-27 TWP- 49.0 RGE-16 ACRES: 1.45 TOWN OF THOMSON TOWNSHIP HIZ 2514 AWI/4 SE1/4 SE1/4 AND E-16 FT OF SWI/4 OF NWI/4 OF SE1/4 OF SE1/4 AWI OF TO FWI/2 OF SE1/4 OF SE1/	2020	\$2569.07	GRIFFITH, TRACY L	ESCT.25 TWP-48.0 REC.17 ACRES.6.52 TOWN OF TWIN LAKES GOVT LOT 1 EX THAT PART WHICH LIES NRLY 8. WILLY OF FOLL DESC LIK COM AT NW COR OF SD SEC ST HS 89 DES SMIN 42 SEC 598.05 FT TO PT ON CUTRLN 10 HAY LAKE RD TH 15 CD BEG MIN 30 SEC W ALG ONTRUN 10.149 FT TH SWRLY ALG LONTR. LN 358.90 FT TH 5 43 DEG 27 MIN 10 SEC W ALG CONTRUN 200 FT TO PT OF BEG TH 5 46 DEG 42		
LEE, THERESA	78-020-7700 Township of Thomson SECT:29 TWP: 49.0 RGE:16 ACRES: 6.20 TOWN OF THOMSON TOWNSHIP THE NRILY 924 FT OF THE NE1/4 OF SE1/4 EX THE ERLY 450 FT AND THE SRLY 390 FT EX HWY 35	2020	\$2054.99	; ; ;	JALIS WITHOUS DOT IN PILOT BOT BY SAID SAID SAID SAID SAID SAID SAID SAID		
SEVERSON, DAREN C & KARI M I I	78-020-7755 Township of Thomson SECT:29 TWP: 49.0 RGE:16 ACRES: 7.79 TOWN OF THOMSON TOWNSHIP S 390 FT OF N 924 FT OF NE1/4 SE1/4 EX E 450	2020	\$2227.30	1	I MIN 50 SEC W 643 FT M/L TO ACT PT OF BEG SUBJ I TO EASE I 81-170-0020 Twnshp of Twin Lakes	2020	\$436.23

Names of Owners, Taxpayers & Interested Parties	Description of Property	Tax Year	Total Tax + Penalties	Names of Owners, Taxpayers & Interested Parties	Description of Property	Tax Year	Total Tax + Penalties
! ! !	SECT:26 TWP: 48.0 RGE:17 ACRES: .00 EVERGREEN ACRES PLAT: 170 LOT:2 BLOCK: 1	! !	i	I LABARRE, KAROLYNN R & BRIAN	86-034-6360 Township of Clear Creek SECT:34 TWP: 46.0 RGE:17 ACRES: 10.00 TOWN OF CLEAR CREEK UND 1/2 INT NW1/4 OF NW1/4 LYING W OF CO RD	1 2020 1	\$258.23
BJORLIN, PAUL & SHARI	81-340-0180 Twnshp of Twin Lakes	2020			155 DOCKET T 8720 & 10622 & T 18239 & 301014		į
	OLD POINT COMFORT PLAT: 340 LOT: 6 BLOCK: PT OF LOTS 6 & 7 LYING BTWN TWO LINES ONE EXT ACROSS LOT 7 ON S SIDE OF PAR TO AND 100 FT	! ! !	•	LABARRE, BRIAN & KAROLYNN	86-034-6361 Township of Clear Creek SECT:34 TWP: 46.0 RGE:17 ACRES: 10.00 TOWN OF CLEAR CREEK UND 1/4 INT IN NW1/4 OF NW1/4 LY WRLY OF CO	2020 1	\$130.20
 -	FROM N BDY LINE OF LOT 7 & TH OTHER LINE EXT ACROSS LOT 6 PAR TO AND 100 FT FROM LAST DESC	!		1 1	I RD 155	I I	1
GRAFF, CURTIS R	LINE DOCKET 269733 81-380-0140 Twnshp of Twin Lakes THE PRESERVE	1 1 2020		LABARRE, BRIAN & KAROLYNN I I	86-034-6363 Township of Clear Creek SECT:34 TWP: 46.0 RGE:17 ACRES: 10.00 TOWN OF CLEAR CREEK UND 1/4 INT IN NW1/4 OF NW1/4 LY WRLY OF CO	1 2020 I	\$130.20
	I PLAT: 380 LOT: 7 BLOCK: 1 I /	! !	i i		RD 155	! !	!
BJORLIN, PAUL & SHARI	81-450-0245 Twnshp of Twin Lakes WATKINS ADDITION TO OLD POINT COMFORT	2020	\$30.38	I ERICKSON, BRYAN I I ERICKSON, DARRIL C JR	I 86-034-6530 Township of Clear Creek SECT:35 TWP: 46.0 RGE:17 ACRES: 35.00 TOWN OF CLEAR CREEK	1 2020 1	1 \$1210.86 1
	PLAT: 450 LOT: BLOCK: 2 BEG AT PT ON E LINE OF LOT 7 IN OLD POINT		! !	ERICKSON, RITA M	NE1/4 NW1/4 EX S 165 FT THEREOF		
	COMFORT SD PT BEING 100 FT MEAS AT RT ANG FROM ERLY EXT OF N LINE OF LOT 7 RUNNING TH SRLY ALG E BDY LINE OF LOTS 7 & 6 TO PT 200	!	i i	CLEMMERSON, PHILIP D	86-034-6746 Township of Clear Creek SECT:36 TWP: 46.0 RGE:17 ACRES: 8.49	2020	\$1352.48
J I	FT DIST MEAS AT RT ANG FROM EXT N LINE OF LOT 7 RUNNING TH ERLY TO CNTRLN OF WENONAH AVE	! !		I ROXBERG, RICHARD M	I TOWN OF CLEAR CREEK I PT OF NW1/4 OF SW1/4 AND PT OF GOVT LT 1 COM	I I	1
	AT PT WHERE SD CNTRLN IS INTERS BY EXT OF S LINE OF BLK 2 IN WATKINS ADD TO OLD POINT COMFORT TH NRLY ALG CNTRLN OF WENOMAH AVE TO PT DUE E	! !	i		AT NW COR OF SD NW1/4 OF SW1/4 TH S 89 DEG 52 MIN 40 SEC E ALG N LINE OF SD NW1/4 OF SW1/4 825 FT TH S 0 DEG 30 MIN 02 SEC E 1833.29 FT	 	
ı	OF PT OF BEG TH RUN W AT RT ANG TO E LN OF LT TO PT OF BEG	!	[I I	TO ACT PT OF BEG TH RETURN N 0 DEG 30 MIN 02 SEC W 1833.29 FT TO N LINE OF SD NW1/4 OF SW1/4 TH S 89 DEG 52 MIN 40 SEC E ALG SD N	I I	i I
SCHLAFER, MELVIN L	81-518-0870 Twnshp of Twin Lakes SECT:17 TWP: 48.0 RGE:16 ACRES: 38.40 TOWN OF TWIN LAKES	1 2020 1	•		LINE 165 FT TH S 0 DEG 30 MIN 02 SEC E 2187 FT TH S 44 DEG 53 MIN 11 SEC W 70.23 FT TH N 89 DEG 43 MIN 50 SEC W 80 FT M/L TO SHORE OF	I I	!
I	SE1/4 SW1/4 EX PART DESC AS FOL COM SE COR TH W 160 FT TH N PAR TO E L 435.6 FT TH E PAR TO	I I	i i	1 1 -	NET LAKE TH NLY ALG SD SHORE 409 FT M/L TO LINE WHICH BEARS S 84 DEG 13 MIN 07 SEC W	!	!
I	S L 160 FT M/L TH S 435.6 FT M/L TO PT OF BEG SUBJ TO EASE	! !	! !		FROM PT OF BEG TH N 84 DEG 13 MIN 07 SEC E ALG SD LINE 45 FT M/L TO PT OF BEG TOGETHER WITH EASE FOR INGRESS & EGRESS OVER W 33 FT		
LABOONE, PATRICK A & SUZANNE M	84-020-0150 Township of Wrenshall SECT: 2 TWP: 47.0 RGE:16 ACRES: 85.60	2020	•	I I	I OF NW1/4 OF SW1/4 & W 33 FT OF N 107 FT OF GOVT LOT 1 & INCL EASE FOR INGRESS & EGRESS	! !	! !
 	TOWN OF WRENSHALL FRAC N1/2 NE1/4 EX COMM AT PT 2 RDS S OF NE COR FOR PT OF BEG TH S 40 RDS TH W & PARL	i i		DOMBECK, PAUL	DOCKET 248576 & 261067 & 311509 88-028-5400 Township of Corona	1 1 2020	\$258.94
I.	WITH N LN 20 RDS TH N & PARL WITH E LN 40 RDS TH E 20 RDS TO PT OF BEG & FRAC NE1/4 NW1/4 E OF HWY 23 EX COMM AT SE COR TH N 340 FT TH W	! !		1	SECT:34 TWP: 48.0 RGE:19 ACRES: 40.00 TOWN OF CORONA SW1/4 OF NE1/4	1	1
	393 FT TO PT ON E R/W LN OF HWY 23 TH S ALG			 WALSH TRUST AGREEMENT	I 88-028-5420 Township of Corona	I 2020	\$348.82
LABOONE, PATRICK A & SUZANNE M	84-020-0320 Township of Wrenshall SECT: 2 TWP: 47.0 RGE:16 ACRES: 204.11	2020	\$5859.00	WALSH, MICHAEL J & JUDITH A	SECT:34 TWP: 48.0 RGE:19 ACRES: 30.00 TOWN OF CORONA NE1/4 OF NW1/4 EX W 330 FT THEREOF	! !	!
	TOWN OF WRENSHALL S1/2 NE1/4 & PT OF SE1/4 NW1/4 LYING E OF HWY S3 EX COMM AT NE COR TH S 575 FT TH W 360 FT	! !		KOECHER, ADAM S & JENNIFER J	88-028-5800 Township of Corona SECT:36 TWP: 48.0 RGE:19 ACRES: 20.00	I 2020	\$50.08
	M/L TO E R/W OF HWY 23 TH NRLY ALG R/W TO N LN OF QTR TH E TO PT OF BEG & N1/2 OF SW1/4	! !	i i	I I	TOWN OF CORONA NE1/4 OF SW1/4 EX W1/2 THEREOF	I I	I I
GREGG, TURNER	LYING E OF HWY 23 & N1/2 OF SE1/4 84-020-1668 Township of Wrenshall	I I ₂₀₂₀	I \$600.27	KOECHER, JAMES J	88-028-5805 Township of Corona SECT:36 TWP: 48.0 RGE:19 ACRES: 20.00	2020	\$1712.13
	SECT:10 TWP: 47.0 RGE:16 ACRES: 15.36 TOWN OF WRENSHALL SE1/4 NE1/4 LYING W OF CNTRLN OF HWY 23 & S	! !			TOWN OF CORONA W1/2 OF NE1/4 OF SW1/4	! !	
	OF N 660 FT SUBJ TO EASE	! !	i	KEDROWSKI, JOHN L & PATTI A	90-010-0280 Township of Eagle SECT: 2 TWP: 48.0 RGE:20 ACRES: 17.45	2020	I \$418.47
LAPLANTE, JOSEPH M	84-020-3110 Township of Wrenshall SECT:19 TWP: 47.0 RGE:16 ACRES: 40.00 TOWN OF WRENSHALL	2020 I			TOWN OF EAGLE \$1/2 SW1/4 OF SW1/4 EX N 300 FT OF W 370 FT THEREOF	I I	! !
LAPLANTE, JOSEPH M SR	NE1/4 SE1/4 84-020-3140 Township of Wrenshall	I I I 2020		I KEDROWSKI, JOHN L & PATTI A	90-010-0290 Township of Eagle SECT: 2 TWP: 48.0 RGE:20 ACRES: 40.00	I 2020	\$257.52
EAT EARLE, GOOD IT WON	SECT:19 TWP: 47.0 RGE:16 ACRES: 13.34 TOWN OF WRENSHALL	I I	1 1	I I	TOWN OF EAGLE SE1/4 OF SW1/4	! !	! !
LAPLANTE, FRANK J SR	SE1/4 SE1/4 EX E1/3 THEREOF & EX W1/3 THEREOF 84-020-3143 Township of Wrenshall	I I ₂₀₂₀	I \$854.98	SEDLANDER, SARAH E	90-010-2355 Township of Eagle SECT:14 TWP: 48.0 RGE:20 ACRES: 3.52	2020	\$51.84
I	SECT:19 TWP: 47.0 RGE:16 ACRES: 13.33 TOWN OF WRENSHALL W1/3 OF SE1/4 SE1/4	! !		SEDLANDER, KAREN L	TOWN OF EAGLE WRLY 160 FT OF GOVT LOT 1 EX N 10 FT RESERVED FOR ROADWAY DOCKET 257157	! !	!
LAPLANTE, FRANK J SR	84-020-3145 Township of Wrenshall	2020	\$560.25	I NICHOLS REVOCABLE LIVING TRUST	90-010-2375 Township of Eagle	2020	\$98.56
	SECT:19 TWP: 47.0 RGE:16 ACRES: 13.33 TOWN OF WRENSHALL E1/3 OF SE1/4 SE1/4	I I		 	SECT:14 TWP: 48.0 RGE:20 ACRES: 5.63 TOWN OF EAGLE BEG AT A PT 357 FT E AND 275 FT N OF SW COR	I I	I I
OLSON REVOCABLE LIVING TRUST	I 84-020-3265 Township of Wrenshall SECT:20 TWP: 47.0 RGE:16 ACRES: 15.90	I 2020	I \$19.53		TH N 350 FT TH E 700 FT TH S 350 FT TH W 700 FT TO BEG PT OF SE1/4 OF SW1/4	! !	!
OLSON, RUSSELL R	TOWN OF WRENSHALL BEG AT PT ON S I N OF SE1/4 OF SW1/4 270 FT W		i i	DAHL, JOSEPH & GAIL	90-010-2760 Township of Eagle SECT:16 TWP: 48.0 RGE:20 ACRES: 40.00	2020	\$1738.17
	SE COR TH N 660 FT TH W TO PT ON W LN OF SE1/4 OF SW1/4 TH S TO SW COR OF SE1/4 OF SW1/4 TH E TO PT OF BEG	I I	i i		TOWN OF EAGLE SE1/4 OF SE1/4	I I	I I
KARI, MICHAEL T	86-022-1000 Township of Clear Creek SECT: 7 TWP: 46.0 RGE:17 ACRES: 40.00	I 2020	\$258.94	MORRISON LIFETIME TRUST, JOAN	90-010-3237 Township of Eagle SECT:18 TWP: 48.0 RGE:20 ACRES: 1.00 TOWN OF EAGLE	2020	\$1769.78
1 	TOWN OF CLEAR CREEK SE1/4 NE1/4	!			PT OF GOV LOT 10 COM SW COR OF LOT 10 TH N ON W LINE 312.47 FT TH N 61 DEG 04 MIN 30 SEC E	!	
BARTZ, ALAN N	86-022-1180 Township of Clear Creek SECT: 8 TWP: 46.0 RGE:17 ACRES: 40.00	2020	\$590.24	 I I	308.07 FT TO PT OF BEG TH N 82 DEG 39 MIN 30 SEC E 120.27 FT TH N 2 DEG 35 MIN W 190 FT TH N 48 DEG 09 MIN 30 SEC W 126.80 FT M/L TO	I I	I I
BARTZ, MARVIN	TOWN OF CLEAR CREEK NW1/4 NW1/4	! !		 	SHORE OF EAGLE LAKE TH SW ON SHORE 150 FT M/L TH S 26 DEG 56 MIN 30 SEC E 225.20 FT M/L TO	1	1
BARTZ, TREVOR A BARTZ, SPENCER J		! !		I I I WINTER, TIMOTHY P	PT OF BEG 90-010-3680 Township of Eagle	2020	\$311.39
SOLHEIM, JOHN H & MARIA J	86-024-1790 Township of Clear Creek SECT:12 TWP: 46.0 RGE:17 ACRES: 40.00	2020	\$308.58	RENTOLA, RODNEY R	SECT:20 TWP: 48.0 RGE:20 ACRES: 40.00 TOWN OF EAGLE NW1/4 OF SE1/4	! !	!
	I TOWN OF CLEAR CREEK I SW1/4 NE1/4 EX 1/3 MIN INT	I I	1	ST GEORGE, PAMELA K		I I	I I
JENSKI, ROBERT J & JAN	86-024-2010 Township of Clear Creek SECT:13 TWP: 46.0 RGE:17 ACRES: 10.00	2020	\$157.50	I BLANKENSHIP, JESSIE L C/D I I ELMER, MERLIN E JR	90-010-4920 Township of Eagle	I I 2020	\$1820.63
	TOWN OF CLEAR CREEK W1/2 OF E1/2 OF NE1/4 OF NW1/4 SUBJ TO EASE	! !	! !	ELMER, ROBERT R & DEBRA D	SECT:27 TWP: 48.0 RGE:20 ACRES: 40.00 TOWN OF EAGLE	I 2020	\$1020.00
JENSKI, ROBERT J & JAN	86-024-2040 Township of Clear Creek SECT:13 TWP: 46.0 RGE:17 ACRES: 40.00	I 2020		I I I HILL, PATRICK B	NW1/4 OF SW1/4 EX MIN INT 90-010-5150 Township of Eagle	I 2020	I \$357.75
	TOWN OF CLEAR CREEK SE1/4 NW1/4	I I	I I		I SECT:28 TWP: 48.0 RGE:20 ACRES: 40.00 I TOWN OF EAGLE SE1/4 OF SW1/4	I I	I I
ERICKSON, DAVID M & JULIE B	86-030-5130 Township of Clear Creek SECT:26 TWP: 46.0 RGE:17 ACRES: 40.00	2020	\$308.16	HILL, KELLY K	90-010-5200 Township of Eagle	2020	\$537.60
	TOWN OF CLEAR CREEK NW1/4 SE1/4 EX 1/2 MIN INT	! !	i	I I	SECT:28 TWP: 48.0 RGE:20 ACRES: 30.00 TOWN OF EAGLE SE1/4 OF SE1/4 EX SW1/4 THEREOF	! !	i
ZELLMER, PAUL R & KRISTIE A 	86-030-5440 Township of Clear Creek SECT:28 TWP: 46.0 RGE:17 ACRES: 20.00 TOWN OF CLEAR CREEK	1 2020 1		I I KOIVISTO, SETH A & MARIAH R	90-010-5225 Township of Eagle SECT:29 TWP: 48.0 RGE:20 ACRES: 20.00	1 1 2020	\$2582.30
 	N1/2 OF NW1/4 OF SW1/4	! !	!		TOWN OF EAGLE E1/2 NW1/4 NE1/4	!	! !
VANGUILDER, DOROTHEA M	86-034-6270 Township of Clear Creek SECT:33 TWP: 46.0 RGE:17 ACRES: 29.26 TOWN OF CLEAR CREEK	2020 I	I 41210.00	I I CLARK, NANCY K	90-270-0360 Township of Eagle WOOD HAVEN	2020	\$27.73
	NE1/4 SE1/4 EX N 330 FT OF E 660 FT & EX COMM 2970 FT S OF CORN COMMON TO SEC 27, 28, 33, & 34 TH S 99 FT TH W 660 FT TH N 99 FT TH E 660	I I	I i	 1 1	PLAT: 270 LOT: 18 BLOCK: LOT 18 DOCKET 302369	I I	I I
	FT TO PT OF BEG SUBJ TO RR & ROAD EASES & EX PT OF NE1/4 OF SE1/4 COM AT SE COR TH N	! !	 	COOPER, CAROL A	92-010-0115 Twnshp of Perch Lake SECT: 1 TWP: 49.0 RGE:18 ACRES: 22.47	2020	\$948.02
ı	309.76 FT TH N 46 DEG 37 MIN 47 SEC W 113.07 FT TO A PT ON CNTRLN OF HWY 23 SD PT BEING PT OF BEG TH CONT N 46 DEG 37 MIN 47 SEC W	!	ı i		TOWN OF PERCH LAKE \$1/2 SW1/4 SW1/4	! !	
	323.76 FT TH N 88 DEG 40 MIN 54 SEC W 435.64 FT TH S 34 DEG 18 MIN 23 SEC E 385.10 FT TH N	I I	ı i	I FOLLETT, DANIEL K & DENISE A	92-010-2040 Twnshp of Perch Lake SECT:12 TWP: 49.0 RGE:18 ACRES: 40.36	2020	\$2085.43
 	88 DEG 23 MIN 34 SEC E 270.75 FT TH S 53 DEG 14 MIN 51 SEC E 100 FT TO CNTRLN OF HWY 23 TH N 36 DEG 45 MIN 09 SEC E ALNG CNTRLN 172.23	!	l i	 	TOWN OF PERCH LAKE SE1/4 OF SW1/4 SUBJ TO EASE	! !	!
I I I SIERCKS, CHARLES	FT TO PT OF BEG 86-034-6320 Township of Clear Creek	I I I 2020	I	I I ENGER, BILLY A SR	92-010-2790 Twnshp of Perch Lake SECT:16 TWP: 49.0 RGE:18 ACRES: 1.00 TOWN OF PERCH LAKE	1 2020 1	\$200.91
	SECT:34 TWP: 46.0 RGE:17 ACRES: 4.04	LUEU		1	COM NE COR SE1/4 OF SE1/4 TH S 150 FT TH W	ı	ı
l I	TOWN OF CLEAR CREEK ALL THAT PT OF NW1/4 OF NE1/4 LY N OF HWY 23	i		i I	290 FT TH N 150 FT TH E TO PT OF BEG	I	I

2021	9

Names of Owners, Taxpayers & Interested Parties	Description of Property	Tax Year	Total Tax + Penalties	Names of Owners, Taxpayers & Interested Parties	Description of Property	Tax Year	Total Tax + Penalties
I I I NELSON, DAVID T	SECT:21 TWP: 49.0 RGE:18 ACRES: 4.13 TOWN OF PERCH LAKE N 600 FT OF E 300 FT OF NE1/4 OF NE1/4 SUBJ TO CTY HWY EASE	2020			PINE GROVE ADDITION PLAT: 230 LOT: BLOCK: 1 LT 15 & UND 1/60 INT IN LOT 11 DOCKET 205861 & 243444 & 243447 & 245372 & 262404 & 266837 & 267777	 	
I I	92-010-4117 Twnshp of Perch Lake SECT-21 TWP: 499 RGE:18 ACRES: 1.23 TOWN OF PERCH LAKE PART OF GOVT LOT 5 OR SW1/4 OF SE1/4 COMM AT MOST N COR OF LOT 16 REL INV CO ADD TO LYND BAY TH SERLY ALD NELTY LINE OF SD LOT 16 A	2020		RICHARDS, WAYNE C & KAREN M	94-046-5050 Township of Progress SECT:32 TWP: 49.0 RGE:19 ACRES: 40.00 TOWN 0F PROGRESS SW1/4 0F SW1/4 SUBJ TO HWY 210 EASE	2020	\$391.50
	DIST OF 33.00 FT TH DEFL 90 DEG LT NERLY ALG SERLY R/W OF PLATTED STREET 355.16 FT TH DEFL 94 DEG 17 MIN RT SERLY 235.24 FT TO PT OF BEG TH CONT ALG SAME LINE 165.22 FT TH DEFL 65		1 	JOHNSON, LYN E & RAE L	96-010-3160 Township of Red Clover SECT:20 TWP: 49.0 RGE:20 ACRES: 40.00 TOWN OF RED CLOVER NW1/4 OF SW1/4	2020 I	\$150.96
	DEG 13 MIN RT SERLY ALG LINE 425.0 FT DIST & PARWITH MERLY EXT OF SERLY LINE OF SOLOT 16 I & SERLY LINE OF SOLOT 16 I & SERLY LINE OF SOLOT 16 A DIST OF 338 FT TO SHORE OF BIG LAKE TH NWRLY ALG SD SHORE TO INTER WITH LINE 275.0 FT DIST & PAR WITH SERLY LINE OF LOT 16 TH NERLY ALG SO LINE 275		 	I JOHNSON, LYN E & RAE L I I I I	96-010-3170 Township of Red Clover SECT:20 TWP: 40.0 RGE:20 ACRES: 40.00 TOWN OF RED CLOVER SW1/4 OF SW1/4	1 2020 1	\$147.63
 	FT DIST & PAR WITH SERLY LINE OF LOT 16 & TH NERLY EXT OF SD LOT 16 A DIST OF 432 FT TO PT OF BEG DOCKET 279183 SPLIT FROM PARCEL 4110		 	JUDHNSON, CHAD & KELLY	96-010-4160 Township of Red Clover SECT:26 TWP: 49.0 RGE:20 ACRES: 40.00 TOWN OF RED CLOVER NET/4 OF SET/4	2020	\$177.12
I SMITH, CANDICE N	92-010-4141 Twnshp of Perch Lake SECT-22 TWP: 49.0 RGE:18 ACRES: 1.00 TOWN OF PERCH LAKE N 193.75 FT OF S 403.75 FT OF E 225 FT OF NE1/4 OF NE1/4 EX RDWAY	2020	I \$1664.39 I I	 IJOHNSON, CHAD & KELLY I I	96-010-4180 Township of Red Clover SECT:26 TWP: 49.0 RGE:20 ACRES: 40.00 TOWN OF RED CLOVER SW1/4 OF SE1/4	I 2020 I	\$226.80 I
NEWGREN, BRANDON J I WOODWARD, TAMIE E	92-010-4222 Twnshp of Perch Lake SEC122 TWP: 49 0 R6E:18 ACRES: 21.41 TOWN OF PERCH LAKE NW1/4 NW1/4 EX PUB RDWY & EX COM NE COR TH W ON N LN 361.5 FTT TA 561.5 FTT HE 361.5 FT TH N 361.5 FT TO BEG & EX TH PT LY W OF SAR 98 & EX S 636 FT OF W 608 FT & EX S 391 FT OF	2020	\$295.18 1 1 1	DIEDRICH, THOMAS R LAMIRANDE, ALYSSA L	98-010-0591 Township of Sawyer SECT: 3 TWP: 48.0 RGE:18 ACRES: 10.03 TOWN OF SAWYER THAT PT OF LOT 2 OR NE1/4 OF SE1/4 LYING BTWN S LN OF RY & S LN OF HWY 210 R/W SUBJ TO HWY 210 EASE	2020	\$85.50
	E 712 FT SUBJ TO PIPELINE EASE & PT OF NW1/4 OF NW1/4 DESC AS FOL COM AT SW COR TH N 386 FT TO PT OF BEG TH E 608 FT TO A PT TH N 250 FT TH W 608 FT TH S 250 FT TO PT OF BEG EX RD R/W		1 1 1 1 1	DIEDRICH, THOMAS R LAMIRANDE, ALYSSA L	98-010-0595 Township of Sawyer SECT: 3 TWP: 48.0 RGE:18 ACRES: 1.80 TOWN OF SAWYER E1/2 OF TH PT OF LOT 2 NE1/4 SE1/4 WHICH LIES S OF N P RY R/W EX A R/W AND EASE ACROSS N 60 FT & EX E 500 FT THEREOF	2020	\$58.59
WUOLLET, RYAN M	92-010-4481 Twinsh of Perch Lake SECT-23 TWP: 49.0 RGE-18 ACRES: 1.00 TOWN OF PERCH LAKE COMM AT NW CORN OF NW1/4 NW1/4 TH S ON W LN OF OTR 660 FT MLT OF PLOF BEG THE 208 FT TH S 208 FT TH W 208 FT TO W LN OF OTR TH N 208 FT TO P TO BEG	2020	\$1566.74	SAARI, ROGER	98-010-2200 Township of Sawyer SECT:10 TWP- 48.0 RGE:18 ACRES: 20.00 TOWN 0F SAWYER NW1/4 OF NE1/4 EX N1/2 THEREOF	1 2020 1 1 1 2020	\$2949.03
IVERSON INN, INC	92-034-5285 Twinshp of Perch Lake SECT:28 TWP: 49.0 RGE:18 ACRES: 2.50 TOWN OF PERCH LAKE	2020	\$51.06		SECT:10 TWP: 48.0 RGE:18 ACRES: 20.00 TOWN OF SAWYER N1/2 OF NW1/4 OF NE1/4	1	
	P TO F GOVT LOT 2 COM AT A PT ON E LIN OF GOVT LOT 345 FT S OF NE COR TH W 295.1 FT TH S 369 FT TH E 295.1 FT TO E LIN TH N 369 FT TO BEG EX RD EASE DOCKET 232435 & 233867 & 239052		 	WEEKS, CATHERINE E & CHRISTOPHER	98-010-2570 Township of Sawyer SECT:12 TWP: 48.0 RGE:18 ACRES: 20.00 TOWN 0F SAWYER N1/2 0F NW1/4 0F NW1/4	2020 1	\$3038.00
KIMINSKI DEVELOPMENTS LLC	92-034-5382 Twnshp of Perch Lake SECT-28 TWP: 49.0 RGE:18 ACRES: 2.40 TOWN OF PERCH LAKE COM SE COR TH N ON CEN LINE OF SAR 9 471 FT TO BEG TH CONT N 150 FT TO A PT TH NW 678.54	2020	\$808.92 I		EXPLANATIONS	1	
1 1 1 1	FT TO PT TH SW ON SHRLINE OF BIG LAKE 57.35 FT TO PT TH SE ON SHRLIN 92.65 FT TH CONT SE 713.81 FT TO PT OF BEG PART OF GOVT LOT 4 SUBJ TO MPL EASE		1 	SE-Southeast; Nrly-Northerly; Srly-Sotherly Swrly-Sothwesterly; NWrly-Northwesterly; Township; R-Range; 1/2-One-half; 1/4-One Hwy or Hy-Highway; Pt-Point; Qt or Qtr-Qu	North; E-East; W-West; NE-Northeast; NW-North, Wrly-Westerly; Erly-Easterly; Esrly-Sotheast Deg-Degrees; TH-Thence; Subdiv-Subdivisios Fourth or One-Quarter; Int-Interest; Blk-Blocluarter; Addn or Add-Addition; Betwn-Between	erly; NErly- n; DO-Ditto c; Min Rt-N ; Pub or Pu	Northeasterly; b; Twp- lineral Rights; bl-Public, In-
JASKARI, WILLIAM JR I SWANSTROM, PATRICIA	92-034-5384 Twnshp of Perch Lake SECT:28 TWP: 49.0 RGE:18 ACRES: 3.70 TOWN OF PERCH LAKE COMM AT SE COR SEC 28 TH N ON CNRTLN OF SAR	2020	\$1523.68 I	Inch; Cen or Ct-Center; Lks-Links; Ang-Ang-Ang-Ang-Ang-Ang-Ang-Ang-Ang-Ang-	gle; R or Runn-Running; Ry R of W-Railroad R on; Fol-Following or Follow	ight of Way	; Cor-Corner;
LEHET, MARGARET	#9 621 FT TO BEG TH CONT N 350 FT TO A PT TH SW 78 DEG 19 MIN 642.40 FT TH CONT S 119 DEG 11 MIN W ALG SHR 150 FT TH S 79 DEG 2 MIN E 678.54 FT TO BEG		 	STATE OF MINNESOTA)	*******	*****	*****
I SOUKKALA, TRENT	92-034-6225 Twnshp of Perch Lake SECT:34 TWP: 49.0 RGE:18 ACRES: 5.00 TOWN OF PERCH LAKE S 466.69 FT OF E 466.69 FT OF NW1/4 OF NE1/4 TOG WITH EASE	2020	I \$791.80 I I		es and says that she is the Auditor/Treasurer of the knows the contents thereof; and that the says		
SMITH, RANDY	92-170-0220 Twnshp of Perch Lake MAPLE GROVE PLAT: 170 LOT: 13 BLOCK: 1 FX IND 15 OF F 15 FT	2020	\$395.90	Kathryn Kortuem, Carlton County Auditor/1 Carlton, Minnesota By: Kelly Lampel	reasurer		
SMITH, RANDY	92-170-0240 Twinshp of Perch Lake MAPLE GROVE PLAT: 170 LOT: 14 BLOCK: 1 DOCKET 289250	2020	\$899.87	Chief Deputy Auditor/Treasurer KellyLampel			
I SMITH, RANDY I	92-170-0260 Twnshp of Perch Lake MAPLE GROVE PLAT: 170 LOT: 15 BLOCK: 1 DOCKET 287225	2020	I I \$717.97 I I	(The Moose Lake Star Gazette issues of M. (The Pine Knot News issues of March 5 and Published in the Pine Knot News on F	d March 19, 2021)		
CONNERS, RICHARD G	92-180-0040 Twinshp of Perch Lake MAPLE RIDGE PARK PLAT: 180 LOT: 2 BLOCK:	2020	\$694.40	I			



The coronavirus has transformed our lives and all levels of government have taken significant steps to address the pandemic. These changes highlight your need for meaningful, accurate information about government action, and transparency is public access laws to shine a light so you can understand what's happening, have a voice in your government and hold public officials accountable.

As the news media industry celebrates Sunshine Week recognizing the importance of access to public information, we thank you for your continued support and patronage.

Newspapers provide sunshine in the darkness.

Pine Knot News • Moose Lake Star Gazette









Call us today! 320-629-7541



- ► Trusted
- ► Respected
- ► Recommended

Plant a Pollinator Garden!

NATIVE PLANT KIT SALE

Pre-order Monarch, Songbird, Pollinator, Shady Area, Raingarden and Shoreline, Deer-Resistant and Pine Mulch Garden Native Plant Kits

NEW THIS YEAR: Pollinator, Songbird, and Monarch native seed mixes that cover 100 square feet!

Order online by June 4, 2021 at:

www.CarltonSWCD.org

Or call 218-384-3891



Pick up your order at Carton SWCD on June 18, 2021



become a member, learn more: www.OACC.us

TO THRIVE, PROSPER, GROW & DEVELOP



ZOOM Workshop for Artists and Creatives Thursday, April 29, 2021 3:00 - 6:00 PM

Learn how to apply for art project commissions

Register online at www.OACC.us

or scan the gr code



Revitalize Cloquet's Historic West End Business District with your amazing talent and fresh ideas!











Joint pain? Not with us.

Return to the activities you enjoy with CMH Orthopedics-now available at the Gateway Family Health Clinics in Moose Lake, Sandstone, and Hinckley.

Board-certified orthopedic surgeons. Expert, personalized care. Make your appointment today.

- Moose Lake
- Sandstone
- Hinckley

Schedule your appointment:

218-878-7660

No referral needed





Public notices are a real victory for county residents

elcome to this joint publication of the delinquent tax list by the Pine Knot News and Moose Lake Star Gazette, which comes to you courtesy of Carlton County and our two locally-based newspapers.

Although the Star Gazette and Pine Knot are not owned by the same company, we do share resources sometimes and have

bid on the county's public notices and legal advertisements together for the past two years. I'd like to think that the arrangement has been a win-win-win the county, the newspapers and our residents.

Why?

One: Maximum transparency Public bodies are required to publish notice of certain actions in a local newspaper. Although our bid costs the county more because it includes two papers the only two papers that office here and pay property taxes here — the Carlton

County commissioners have decided it's worth it to make sure readers across the county know what's going on. Choose just one paper and it's like deciding who's more important: the residents in northern or southern Carlton County. By choosing both, readers across the county have access to meeting notices, law changes, minutes and more.

Two: Maximum coverage

Our two newspapers are delivered to far more people around the county than any others. In addition, the Pine Knot also publishes the county public notices — along with every public notice in our paper - to a statewide database (mnpublicnotice.com) that is searchable by anyone with internet access.

So, why should you care about public notices? After all, these dry accounts of meetings and court hearings aren't always the most stimulating or entertaining reading. Yet, they contain information of vital importance.

While a newspaper story — by design — will often only focus on what the reporter deems the most important actions taken by a public body, meeting minutes give a summary of everything

that transpired.

Notices of upcoming meetings give residents the opportunity to attend and give input on an issue, whether it's a fee the city is going to charge for road and sewer repair, making chickens legal or unfolding plans for the future of the county jail.

People often post court notices for probate or parental rights when they can't

otherwise reach people, or to reach people they may not even know exist.

Legal notices have been around since the early days of our country, and are required to be disseminated by an independent third party. Governing bodies are required to post proposed changes to code or statute, zoning changes, meeting minutes, meeting notices and more. Of course that doesn't prevent the county, city, township

or school from posting legal notices to their own websites or a bulletin board, but requiring that the notice also be published in a local newspaper means it can't be hidden in a hallway, or removed from a website, or its text altered after the fact.

The beauty of printing public notices means readers can clip it out of a printed newspaper and keep them for all eternity. And historians can find the notices in the future. What might be insignificant today could be a key to unlocking mysteries

We encourage readers to peruse the public notices when you read the paper each week, because you never know what you might find.

And next time you see a county commissioner, thank them for choosing to share their public notices with the entire


Whether it's knowing that your boss didn't pay her property taxes, or that a baby was brought to a local firehall, public notices contain important local information.

It's worth the time to read them.

Jana Peterson is the editor of the Pine Knot News and often gets great story ideas from reading public notices in the newspaper.



FROM THE EDITOR



A hike in taxes, but you didn't know

Drilling on state land, but without public input.

Toxic water polluting the community, but with no warning to you.

Sunshine Act and Right-to-Know laws prevent scenarios such as these by guaranteeing your right to access government meetings and public records. These laws ensure government transparency and accountability, the cornerstone of

Our journalists fight for access to government activity to keep you informed, securing your vital role in public decision-

Newspapers provide sunshine in the darkness.

Pine Knot News • Moose Lake Star Gazette



